
# UNIVERSITY AND COLLEGE LANDS (SAINT PAUL'S COLLEGE AND WESLEY COLLEGE) BILL, 1957.

Schedule of the Amendment referred to in Legislative Council's Message of 2 April, 1957.

Page 2, clause 1. After line 8 insert-

(2) This Act shall commence upon a day to be appointed by the Governor and notified by proclamation published in the Gazette.

74407 201-



This Public Bill originated in the LEGISLATIVE ASSEMBLY, and, having this day passed, is now ready for presentation to the LEGISLATIVE COUNCIL for its concurrence.

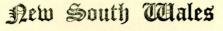
> ALLAN PICKERING, Clerk of the Legislative Assembly.

Legislative Assembly Chamber, Sydney, 27 March, 1957.

The LEGISLATIVE COUNCIL has this day agreed to this Bill with an Amendment.

> J. R. STEVENSON, Clerk of the Parliaments.

Legislative Council Chamber, Sydney, 2 April, 1957.





# ANNO SEXTO

# ELIZABETHÆ II REGINÆ

# Act No. , 1957.

An Act to vest in trustees for The Principal and Councillors of Wesley College certain land formerly vested in trustees for The Warden and Fellows of Saint Paul's College; to declare the trusts upon which that land and certain other lands held by the trustees for such colleges shall be held; to create in favour of such trustees rights of way over certain lands; and for purposes connected therewith.

BE

74407 201-

\*\*\*\*\*

\* \* \*

NOTE .- The words to be inserted are printed in black letter.

) E it enacted by the Queen's Most Excellent Majesty, B by and with the advice and consent of the Legislative Council and Legislative Assembly of New South Wales in Parliament assembled, and by the authority of 5 the same, as follows :---

1. (1) This Act may be cited as the "University and Short title College Lands (Saint Paul's College and Wesley College) and com-mencement. Act, 1957."

# (2) This Act shall commence upon a day to be 10 appointed by the Governor and notified by proclamation published in the Gazette.

2. (1) The land described in Schedule One to this Act Vesting of is hereby vested in the trustees for Wesley College for an certain land in trustees estate in fee simple freed and discharged from all trusts for Wesley 15 affecting the land immediately before the commencement <sup>College.</sup> of this Act.

(2) From and after the commencement of this Act Declaration the trustees for Wesley College shall, notwithstanding of trusts any occurrence or transaction before such commencement, trustees for 20 hold the land described in Schedule One to this Act Wesley College shall together with the land described in the First Schedule to hold certain the indenture of subgrant mentioned in subsection four land. of this section and the right of way over the land described in the Second Schedule to such indenture of 25 subgrant upon the same trusts as those for the use and benefit of The Principal and Councillors of Wesley College in and by such indenture of subgrant declared and subject to the same provisos and conditions (including, but without limiting the generality of the foregoing 30 provisions of this subsection, the proviso or condition

relating to the nomination or election of new trustees and the proviso or condition declaring the circumstances in which the trusts for the use and benefit of The Principal and Councillors of Wesley College become void cease and 35 determine) as those in such indenture of subgrant contained.

## University and College Lands (Saint Paul's College and Wesley College).

(3) Notwithstanding anything in any instrument Creation of contained, the trustees for Wesley College shall have full right of right and liberty for themselves and their successors and certain land every person authorised by them and their successors and in favour 5 for The Principal and Councillors of Wesley College, for Wesley the Principal, Councillors, tutors, students, tradesmen, <sup>College</sup> servants and visitors of Wesley College at all times by day or night with or without horses, cattle or other animals, carriages, motor cars or other vehicles of any 10 description to pass and repass along the land described in Schedule Two to this Act as a means of access to and

from the right of way mentioned in subsection two of this section from and to the land which such trustees from time to time hold as trustees for The Principal and 15 Councillors of Wesley College.

(4) In this section—

"trustees for Wesley College" means the persons who immediately before the commencement of this Act were the trustees of the land described in the First Schedule and of the right of way over the land described in the Second Schedule to the indenture of subgrant dated the eighth day of December, one thousand nine hundred and twenty-six, and made between The University of Sydney of the first part, The Honourable Sir William Portus Cullen, The Honourable Mr. Justice Philip Whistler Street, the Reverend Leslie Ernest Bennett, Ebenezer Frank Vickery, Esquire, and Frederick Cull, Esquire of the second part and The Principal and Councillors of Wesley College of the third part.

3. (1) From and after the commencement of this Modification of subgrant Actto Saint

Paul's College and declaration

(a) the indenture of subgrant mentioned in sub- of trusts upon which section three of this section shall be read and land in construed as if the land subgranted by the modified subgrant is indenture to be held.

Interpretation.

way over of trustees

25

20

30

University and College Lands (Saint Paul's College and Wesley College).

> indenture had been the land described in Schedule Three to this Act and as if the plan on the indenture had been omitted therefrom; and

(b) the trustees for Saint Paul's College shall, notwithstanding any occurrence or transaction before such commencement, hold the land described in Schedule Three to this Act upon the same trusts as those for the use and benefit of The Warden and Fellows of Saint Paul's College in and by such indenture of subgrant declared and subject to the same provisos and conditions (including, but without limiting the generality of the foregoing provisions of this paragraph, the proviso or condition relating to the nomination or election of new trustees and the proviso or condition declaring the circumstances in which the trusts for the use and benefit of The Warden and Fellows of Saint Paul's College become void cease and determine) as those in such indenture of subgrant contained.

(2) Notwithstanding anything in this Act or any Creation of other instrument contained, the trustees for Saint Paul's right of way College shall have full right and liberty for themselves land in and their successors and every person authorised by them favour of trustees for

25 and their successors and for The Warden and Fellows of Saint Paul's Saint Paul's College, the Warden, Fellows, tutors, <sup>College.</sup> students, tradesmen, servants and visitors of Saint Paul's College at all times by day or night with or without horses, cattle or other animals, carriages, motor cars or

**30** other vehicles of any description to pass and repass along the lands described in Schedules Four and Five to this Act as a means of access to and from Carillon Avenue from and to the land described in Schedule Three to this Act.

Interpreta-

35

- (3) In this section—
- "trustees for Saint Paul's College" means the <sup>tion.</sup> persons who immediately before the commencement of this Act were the trustees of the land described in the First Schedule to the indenture of

10

5

20

15

University and College Lands (Saint Paul's College and Wesley College).

> of subgrant dated the twenty-ninth day of October, one thousand nine hundred and twentyfour, and made between the University of Sydney of the first part The Honourable Sir William Portus Cullen, The Honourable Mr. Justice Philip Whistler Street, Alfrey Becher Stewart White, Esquire, Francis Alfred Allison Russell, Esquire, and the Reverend Arthur Henry Garnsey of the second part and The Warden and Fellows of Saint Paul's College of the third part.

4. Except to the extent specified in subsection one of Saving. section three of this Act, nothing in this Act shall affect the provisions of section seven of the University and 15 College Lands and Victoria Park Act, 1924-1937.

### SCHEDULE ONE.

Description of land divested from trustees for Saint Paul's College (2). and vested in trustees for Wesley College.

ALL THAT piece or parcel of land having an area of 1 rood 37 20 perches situate in the Parish of Petersham, County of Cumberland and State of New South Wales, being part of one hundred and twenty-six acres granted to the University of Sydney on the eighteenth day of January one thousand eight hundred and fifty-five, COM-

MENCING at the north-eastern corner of land vested in the trustees 25 for Wesley College, and bounded thence on the south-west by a line bearing 169 degrees 27 minutes 30 seconds for 308 feet  $7\frac{1}{2}$  inches; thence on the south-east by lines bearing 24 degrees 41 minutes for 102 feet  $6\frac{3}{4}$  inches, and 1 degree 41 minutes for 224 feet 8 inches to the northern boundary of land vested in trustees for Saint Paul's

**30** College; and bounded thence on the north by part of that northern boundary of that last-mentioned land being a line bearing 262 degrees 17 minutes for 106 feet  $10\frac{1}{2}$  inches to the point of commencement, be the said several dimensions all a little more or less.

### SCHEDULE TWO.

Sec. 2 (3).

Sec. 2 (1)

35 Description of site of right of way created in favour of trustees for Wesley College and others over land being part of Western Avenue.

ALL THAT piece or parcel of land having an area of 29½ perches situate in the Parish of Petersham, County of Cumberland and State 40 of New South Wales, being part of one hundred and twenty-six acres granted

10

### University and College Lands (Saint Paul's College and Wesley College).

granted to the University of Sydney on the eighteenth day of January one thousand eight hundred and fifty-five, COMMENCING at a point on the north-western boundary of land vested in the trustees for Wesley College bearing 40 degrees 49 minutes 30 seconds and distant 54 feet from the westernmost corner of that land, and bounded thence on the south-east by part of that north-western boundary of land vested in the trustees for Wesley College, being a line bearing 40 degrees 49 minutes 30 seconds for 263 feet 1½ inches to the north-western corner of the land vested in the trustees for

10 Wesley College; thence on the north by the westerly prolongation of the northern boundary of the land vested in the trustees for Wesley College, being a line bearing 262 degrees 17 minutes for 49 feet 10 inches; thence on the north-west by a line bearing 220 degrees 49 minutes 30 seconds for 225 feet 94 inches; and bounded thence on

15 the south-west by a line bearing 130 degrees 49 minutes 30 seconds for 33 feet to the point of commencement, be the said several dimensions all a little more or less.

### SCHEDULE THREE.

Description of residue of land held by trustees for Saint Paul's Sec. 3 (1). 20 College.

ALL THAT piece or parcel of land having an area of 14 acres 3 roods 23 perches situate in the Parish of Petersham, County of Cumberland and State of New South Wales being the whole of the land comprised in Crown Grant Registered Volume 1375 Folio 60 25 together with part of one hundred and twenty-six acres granted to the University of Sydney on the eighteenth day of January one thousand eight hundred and fifty-five, COMMENCING on the northwestern alignment of City Road (formerly known as Newtown Road), at a point bearing north-easterly and distant 89 feet 23 inches from

30 its intersection with the northern alignment of Carillon Avenue (formerly known as Saint Paul's Road) and bounded thence on part of the south-east by the north-western alignment of City Road ninety feet wide, being lines bearing 40 degrees 28 minutes 20 seconds for 307 feet 5½ inches, and 38 degrees 45 minutes for 121 feet 6½ inches;

- 35 thence on part of the north-east by a fenced line bearing 327 degrees 07 minutes for 55 feet 91 inches; thence on part of the south-east by a fenced line bearing 36 degrees 52 minutes for 95 feet 111 inches to a point which lies on the prolongation of the north-eastern side of a stone lodge; thence again on part of the north-east by a line
- 40 bearing 306 degrees 31 minutes for 158 feet 6 inches, and by a circularly curved line of 100 feet radius concave towards the east whose length is 79 feet 10<sup>1</sup>/<sub>2</sub> inches and whose chord bears 329 degrees 24 minutes for 77 feet 9<sup>1</sup>/<sub>4</sub> inches, and again by a straight line bearing 352 degrees 17 minutes for 277 feet 10<sup>1</sup>/<sub>4</sub> inches; thence on part of the

the north by a line bearing 262 degrees 17 minutes for 161 feet 8 inches; thence again on part of the north-east by a fenced line bearing 327 degrees 58 minutes for 180 feet; thence again on part of the north by a line bearing 262 degrees 17 minutes for 397 feet  $1\frac{1}{2}$  inches to the north-eastern corner of the lands described in Schedule One to this Act; thence generally on the south-west by lines separating subject area from the lands described in Schedule One to

this Act and Women's College land bearing 181 degrees 41 minutes for 224 feet 8 inches; 204 degrees 41 minutes for 102 feet 6<sup>3</sup>/<sub>4</sub> inches;
10 169 degrees 27 minutes 30 seconds for 461 feet 8<sup>1</sup>/<sub>2</sub> inches (partly fenced); 149 degrees 41 minutes for 124 feet 9 inches; 169 degrees

04 minutes for 50 feet (along the edge of an eaves gutter); 81 degrees 12 minutes for 2 feet 4½ inches, and along a line in part fenced bearing 169 degrees 30 minutes for 118 feet 10 inches to the northern

- 15 alignment of Carillon Avenue aforesaid; thence on part of the south by that alignment bearing 88 degrees 16 minutes for 20 feet to the south-western corner of a stone pillar; thence on part of the northeast by a fenced line bearing 349 degrees 04 minutes for 121 feet 7 inches; thence again on part of the south by lines passing partly
- 20 along a fence, touching the north-western corner of a brick building and again passing along a fence bearing 87 degrees 27 minutes for 163 feet 94 inches; and 88 degrees 15 minutes 40 seconds for 253 feet 14 inches and bounded thence again on part of the west by a fenced line being the eastern boundary of land comprised in Crown Grant
- 25 Registered Volume 2352 Folio 207, bearing 174 degrees 31 minutes for 56 feet 5 inches to the point of commencement, be the said several dimensions all a little more or less.

### SCHEDULE FOUR.

Sec. 3 (2).

Description of site of right of way created in favour of trustees for 30 Saint Paul's College and others over part of Wesley College land.

ALL THAT piece or parcel of land, in the Parish of Petersham, County of Cumberland and State of New South Wales, being part of one hundred and twenty-six acres granted to the University of Sydney on the eighteenth day of January one thousand eight

35 hundred and fifty-five, COMMENCING at the north-eastern corner of the land described in Schedule One to this Act and bounded thence on the north partly by the northern boundary of the land described in Schedule One to this Act and partly by the northern boundary of Wesley College land being a line bearing 262 degrees 17 minutes for

40 155 feet 64 inches to the south-eastern side of a private roadway known as Western Avenue; thence on the north-west by that side of Western Avenue bearing 220 degrees 49 minutes 30 seconds for 30 feet 24 inches; thence on the south by lines bearing and distant respectively

respectively 82 degrees 17 minutes for 72 feet 3 inches, and 87 degrees 44 minutes for 101 feet 51 inches to the boundary between land described in Schedule One to this Act and Saint Paul's College land; and bounded thence on the east by part of that boundary being a line bearing 1 degree 41 minutes for 30 feet to the point of commencement, be the said several dimensions all a little more or less.

### SCHEDULE FIVE.

Sec. 3 (2).

Description of site of right of way created in favour of trustees for Saint Paul's College and others over land being part of Western Avenue.

ALL THAT piece or parcel of land having an area of 3 roods 15<sup>1</sup>/<sub>2</sub> perches situate in the Parish of Petersham, County of Cumberland and State of New South Wales, being part of one hundred and twenty-six acres granted to the University of Sydney on the eighteenth

15 day of January one thousand eight hundred and fifty-five, COM-MENCING on the northern alignment of Carillon Avenue (formerly known as Saint Paul's Road) at the south-western corner of the Women's College land, being a point bearing 268 degrees 16 minutes and distant 706 feet 2<sup>1</sup>/<sub>2</sub> inches from the intersection of that alignment

20 with the western alignment of City Road and bounded thence on the east by the western boundary of the Women's College land, and by the western boundary of the Wesley College land being a line bearing 349 degrees 26 minutes for 808 feet; thence on the south-east by the north-western boundary of the Wesley College land being a line in

25 part fenced bearing 40 degrees 49 minutes 30 seconds for 317 feet  $1\frac{1}{2}$  inches to the north-western corner of the Wesley College land; thence on the north by the westerly prolongation of the northern boundary of the Wesley College land bearing 262 degrees 17 minutes for 49 feet 10 inches; thence on the north-west by a line bearing

30 220 degrees 49 minutes 30 seconds for 295 feet 7<sup>3</sup>/<sub>4</sub> inches; thence on the west by a line bearing 169 degrees 26 minutes for 818 feet 9 inches to the abovementioned northern alignment of Carillon Avenue; and bounded thence on the south by that alignment bearing 88 degrees 16 minutes for 33 feet 4<sup>3</sup>/<sub>4</sub> inches to the point of commencement, be 35 the said several dimensions all a little more or less.

Sydney: A. H. Pettifer, Government Printer-1957.

19d. |

5

10

This PUBLIC BILL originated in the LEGISLATIVE ASSEMBLY, and, having this day passed, is now ready for presentation to the LEGISLATIVE COUNCIL for its concurrence.

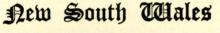
> ALLAN PICKERING, Clerk of the Legislative Assembly.

Legislative Assembly Chamber, Sydney, 27 March, 1957.

The LEGISLATIVE COUNCIL has this day agreed to this Bill with an Amendment.

Clerk of the Parliaments.

Legislative Council Chamber, Sydney, April, 1957.





# ANNO SEXTO

# ELIZABETHÆ II REGINÆ

# Act No. , 1957.

An Act to vest in trustees for The Principal and Councillors of Wesley College certain land formerly vested in trustees for The Warden and Fellows of Saint Paul's College; to declare the trusts upon which that land and certain other lands held by the trustees for such colleges shall be held; to create in favour of such trustees rights of way over certain lands; and for purposes connected therewith.

74407 201-

BE

NOTE .- The words to be *inserted* are printed in black letter.

**B**<sup>E</sup> it enacted by the Queen's Most Excellent Majesty, by and with the advice and consent of the Legislative Council and Legislative Assembly of New South Wales in Parliament assembled, and by the authority of

5 the same, as follows :--

1. (1) This Act may be cited as the "University and Short title College Lands (Saint Paul's College and Wesley College) and com-mencement. Act, 1957."

# (2) This Act shall commence upon a day to be 10 appointed by the Governor and notified by proclamation published in the Gazette.

2. (1) The land described in Schedule One to this Act vesting of is hereby vested in the trustees for Wesley College for an certain land in trustees estate in fee simple freed and discharged from all trusts for Wesley 15 affecting the land immediately before the commencement <sup>College.</sup>

of this Act.

(2) From and after the commencement of this Act Declaration the trustees for Wesley College shall, notwithstanding of trusts any occurrence or transaction before such commencement, trustees for 20 hold the land described in Schedule One to this Act Wesley College shall together with the land described in the First Schedule to hold certain the indenture of subgrant mentioned in subsection four land. of this section and the right of way over the land described in the Second Schedule to such indenture of 25 subgrant upon the same trusts as those for the use and

benefit of The Principal and Councillors of Wesley College in and by such indenture of subgrant declared and subject to the same provisos and conditions (including, but without limiting the generality of the foregoing

30 provisions of this subsection, the proviso or condition relating to the nomination or election of new trustees and the proviso or condition declaring the circumstances in which the trusts for the use and benefit of The Principal and Councillors of Wesley College become void cease and 35 determine) as those in such indenture of subgrant

contained.

(3)

(3) Notwithstanding anything in any instrument Creation of contained, the trustees for Wesley College shall have full right of right and liberty for themselves and their successors and certain land every person authorised by them and their successors and in favour

5 for The Principal and Councillors of Wesley College, for Wesley the Principal, Councillors, tutors, students, tradesmen, College and others. servants and visitors of Wesley College at all times by day or night with or without horses, cattle or other animals, carriages, motor cars or other vehicles of any

10 description to pass and repass along the land described in Schedule Two to this Act as a means of access to and from the right of way mentioned in subsection two of this section from and to the land which such trustees from time to time hold as trustees for The Principal and

15 Councillors of Wesley College.

(4) In this section—

"trustees for Wesley College" means the persons who immediately before the commencement of this Act were the trustees of the land described in the First Schedule and of the right of way over the land described in the Second Schedule to the indenture of subgrant dated the eighth day of December, one thousand nine hundred and twenty-six, and made between The University of Sydney of the first part, The Honourable Sir William Portus Cullen, The Honourable Mr. Justice Philip Whistler Street, the Reverend Leslie Ernest Bennett, Ebenezer Frank Vickery, Esquire, and Frederick Cull, Esquire of the second part and The Principal and Councillors of Wesley College of the third part.

3. (1) From and after the commencement of this Modification of subgrant to Saint Paul's College and

declaration (a) the indenture of subgrant mentioned in sub- of trusts section three of this section shall be read and land in construed as if the land subgranted by the modified subgrant is indenture to be held.

tion.

Interpreta-

35

Act-

20

25

Act No. , 1957.

> indenture had been the land described in Schedule Three to this Act and as if the plan on the indenture had been omitted therefrom; and

(b) the trustees for Saint Paul's College shall, notwithstanding any occurrence or transaction before such commencement, hold the land described in Schedule Three to this Act upon the same trusts as those for the use and benefit of The Warden and Fellows of Saint Paul's College in and by such indenture of subgrant declared and subject to the same provisos and conditions (including, but without limiting the generality of the foregoing provisions of this paragraph, the proviso or condition relating to the nomination or election of new trustees and the proviso or condition declaring the circumstances in which the trusts for the use and benefit of The Warden and Fellows of Saint Paul's College become void cease and determine) as those in such indenture of subgrant contained.

(2) Notwithstanding anything in this Act or any Creation of other instrument contained, the trustees for Saint Paul's right of way over certain College shall have full right and liberty for themselves land in and their successors and every person authorised by them favour of trustees for 25 and their successors and for The Warden and Fellows of Saint Paul's. Saint Paul's College, the Warden, Fellows, tutors, College. students, tradesmen, servants and visitors of Saint Paul's College at all times by day or night with or without horses, cattle or other animals, carriages, motor cars or

30 other vehicles of any description to pass and repass along the lands described in Schedules Four and Five to this Act as a means of access to and from Carillon Avenue from and to the land described in Schedule Three to this Act.

Interpreta-

"trustees for Saint Paul's College" means the tion. persons who immediately before the commencement of this Act were the trustees of the land described in the First Schedule to the indenture of

20

5

10

15

35

(3) In this section—

University and College Lands (Saint Paul's College and Wesley College).

of subgrant dated the twenty-ninth day of October, one thousand nine hundred and twentyfour, and made between the University of Sydney of the first part The Honourable Sir William Portus Cullen, The Honourable Mr. Justice Philip Whistler Street, Alfrey Becher Stewart White, Esquire, Francis Alfred Allison Russell, Esquire, and the Reverend Arthur Henry Garnsey of the second part and The Warden and Fellows of Saint Paul's College of the third part.

4. Except to the extent specified in subsection one of Saving. section three of this Act, nothing in this Act shall affect the provisions of section seven of the University and 15 College Lands and Victoria Park Act, 1924-1937.

### SCHEDULE ONE.

Sec. 2 (1)

Description of land divested from trustees for Saint Paul's College (2). and vested in trustees for Wesley College.

ALL THAT piece or parcel of land having an area of 1 rood 37 20 perches situate in the Parish of Petersham, County of Cumberland and State of New South Wales, being part of one hundred and twenty-six acres granted to the University of Sydney on the eighteenth day of January one thousand eight hundred and fifty-five, COM-MENCING at the north-eastern corner of land vested in the trustees

25 for Wesley College, and bounded thence on the south-west by a line bearing 169 degrees 27 minutes 30 seconds for 308 feet  $7\frac{1}{2}$  inches; thence on the south-east by lines bearing 24 degrees 41 minutes for 102 feet  $6\frac{3}{4}$  inches, and 1 degree 41 minutes for 224 feet 8 inches to the northern boundary of land vested in trustees for Saint Paul's

30 College; and bounded thence on the north by part of that northern boundary of that last-mentioned land being a line bearing 262 degrees 17 minutes for 106 feet 10<sup>1</sup>/<sub>2</sub> inches to the point of commencement, be the said several dimensions all a little more or less.

### SCHEDULE TWO.

Sec. 2 (3).

35 Description of site of right of way created in favour of trustees for Wesley College and others over land being part of Western Avenue.

ALL THAT piece or parcel of land having an area of 29½ perches situate in the Parish of Petersham, County of Cumberland and State 40 of New South Wales, being part of one hundred and twenty-six acres granted

10

5

granted to the University of Sydney on the eighteenth day of January one thousand eight hundred and fifty-five, COMMENCING at a point on the north-western boundary of land vested in the trustees for Wesley College bearing 40 degrees 49 minutes 30 seconds and distant 54 feet from the westernmost corner of that land, and bounded thence on the south-east by part of that north-western boundary of land vested in the trustees for Wesley College, being a line bearing 40 degrees 49 minutes 30 seconds for 263 feet 1½ inches to the north-western corner of the land vested in the trustees for

5

10 Wesley College; thence on the north by the westerly prolongation of the northern boundary of the land vested in the trustees for Wesley College, being a line bearing 262 degrees 17 minutes for 49 feet 10 inches; thence on the north-west by a line bearing 220 degrees 49 minutes 30 seconds for 225 feet 94 inches; and bounded thence on

15 the south-west by a line bearing 130 degrees 49 minutes 30 seconds for 33 feet to the point of commencement, be the said several dimensions all a little more or less.

### SCHEDULE THREE.

Description of residue of land held by trustees for Saint Paul's Sec. 3 (1). College.

20 College. ALL THAT piece or parcel of land having an area of 14 acres 3 roods 23 perches situate in the Parish of Petersham, County of Cumberland and State of New South Wales being the whole of the land comprised in Crown Grant Registered Volume 1375 Folio 60

- 25 together with part of one hundred and twenty-six acres granted to the University of Sydney on the eighteenth day of January one thousand eight hundred and fifty-five, COMMENCING on the northwestern alignment of City Road (formerly known as Newtown Road), at a point bearing north-easterly and distant 89 feet 23 inches from
- 30 its intersection with the northern alignment of Carillon Avenue (formerly known as Saint Paul's Road) and bounded thence on part of the south-east by the north-western alignment of City Road ninety feet wide, being lines bearing 40 degrees 28 minutes 20 seconds for 307 feet 5½ inches, and 38 degrees 45 minutes for 121 feet 6½ inches;
- 35 thence on part of the north-east by a fenced line bearing 327 degrees 07 minutes for 55 feet 91 inches; thence on part of the south-east by a fenced line bearing 36 degrees 52 minutes for 95 feet 111 inches to a point which lies on the prolongation of the north-eastern side of a stone lodge; thence again on part of the north-east by a line
- 40 bearing 306 degrees 31 minutes for 158 feet 6 inches, and by a circularly curved line of 100 feet radius concave towards the east whose length is 79 feet 10½ inches and whose chord bears 329 degrees 24 minutes for 77 feet 9¼ inches, and again by a straight line bearing 352 degrees 17 minutes for 277 feet 10¼ inches; thence on part of the

1 Same

the north by a line bearing 262 degrees 17 minutes for 161 feet 8 inches; thence again on part of the north-east by a fenced line bearing 327 degrees 58 minutes for 180 feet; thence again on part of the north by a line bearing 262 degrees 17 minutes for 397 feet  $1\frac{1}{2}$  inches to the north-eastern corner of the lands described in

- 5 1½ inches to the north-eastern corner of the lands described in Schedule One to this Act; thence generally on the south-west by lines separating subject area from the lands described in Schedule One to this Act and Women's College land bearing 181 degrees 41 minutes for 224 feet 8 inches; 204 degrees 41 minutes for 102 feet 64 inches;
- 10 169 degrees 27 minutes 30 seconds for 461 feet 8½ inches (partly fenced); 149 degrees 41 minutes for 124 feet 9 inches; 169 degrees 04 minutes for 50 feet (along the edge of an eaves gutter); 81 degrees 12 minutes for 2 feet 4½ inches, and along a line in part fenced bearing 169 degrees 30 minutes for 118 feet 10 inches to the northern
- 15 alignment of Carillon Avenue aforesaid; thence on part of the south by that alignment bearing 88 degrees 16 minutes for 20 feet to the south-western corner of a stone pillar; thence on part of the northeast by a fenced line bearing 349 degrees 04 minutes for 121 feet 7 inches; thence again on part of the south by lines passing partly
- 20 along a fence, touching the north-western corner of a brick building and again passing along a fence bearing 87 degrees 27 minutes for 163 feet 94 inches; and 88 degrees 15 minutes 40 seconds for 253 feet 14 inches and bounded thence again on part of the west by a fenced line being the eastern boundary of land comprised in Crown Grant
- 25 Registered Volume 2352 Folio 207, bearing 174 degrees 31 minutes for 56 feet 5 inches to the point of commencement, be the said several dimensions all a little more or less.

### SCHEDULE FOUR.

Sec. 3 (2).

## Description of site of right of way created in favour of trustees for 30 Saint Paul's College and others over part of Wesley College land.

ALL THAT piece or parcel of land, in the Parish of Petersham, County of Cumberland and State of New South Wales, being part of one hundred and twenty-six acres granted to the University of Sydney on the eighteenth day of January one thousand eight

35 hundred and fifty-five, COMMENCING at the north-eastern corner of the land described in Schedule One to this Act and bounded thence on the north partly by the northern boundary of the land described in Schedule One to this Act and partly by the northern boundary of Wesley College land being a line bearing 262 degrees 17 minutes for

40 155 feet 61 inches to the south-eastern side of a private roadway known as Western Avenue; thence on the north-west by that side of Western Avenue bearing 220 degrees 49 minutes 30 seconds for 30 feet 21 inches; thence on the south by lines bearing and distant respectively

respectively 82 degrees 17 minutes for 72 feet 3 inches, and 87 degrees 44 minutes for 101 feet 5<sup>1</sup>/<sub>4</sub> inches to the boundary between land described in Schedule One to this Act and Saint Paul's College land; and bounded thence on the east by part of that boundary being a line bearing 1 degree 41 minutes for 30 feet to the point of commencement, be the said several dimensions all a little more or less.

5

### SCHEDULE FIVE.

Sec. 3 (2).

Description of site of right of way created in favour of trustees for Saint Paul's College and others over land being part of Western 10 Avenue.

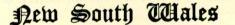
ALL THAT piece or parcel of land having an area of 3 roods  $15\frac{1}{2}$  perches situate in the Parish of Petersham, County of Cumberland and State of New South Wales, being part of one hundred and twenty-six acres granted to the University of Sydney on the eighteenth

- 15 day of January one thousand eight hundred and fifty-five, COM-MENCING on the northern alignment of Carillon Avenue (formerly known as Saint Paul's Road) at the south-western corner of the Women's College land, being a point bearing 268 degrees 16 minutes and distant 706 feet 2½ inches from the intersection of that alignment
- 20 with the western alignment of City Road and bounded thence on the east by the western boundary of the Women's College land, and by the western boundary of the Wesley College land being a line bearing 349 degrees 26 minutes for 808 feet; thence on the south-east by the north-western boundary of the Wesley College land being a line in
- 25 part fenced bearing 40 degrees 49 minutes 30 seconds for 317 feet  $1\frac{1}{2}$  inches to the north-western corner of the Wesley College land; thence on the north by the westerly prolongation of the northern boundary of the Wesley College land bearing 262 degrees 17 minutes for 49 feet 10 inches; thence on the north-west by a line bearing
- 30 220 degrees 49 minutes 30 seconds for 295 feet 7<sup>3</sup>/<sub>4</sub> inches; thence on the west by a line bearing 169 degrees 26 minutes for 818 feet 9 inches to the abovementioned northern alignment of Carillon Avenue; and bounded thence on the south by that alignment bearing 88 degrees 16 minutes for 33 feet 4<sup>3</sup>/<sub>4</sub> inches to the point of commencement, be
- 35 the said several dimensions all a little more or less.

This PUBLIC BILL originated in the LEGISLATIVE ASSEMBLY, and, having this day passed, is now ready for presentation to the LEGISLATIVE COUNCIL for its concurrence.

> ALLAN PICKERING, Clerk of the Legislative Assembly.

Legislative Assembly Chamber, Sydney, 27 March, 1957.





ANNO SEXTO

# ELIZABETHÆ II REGINÆ

# Act No. , 1957.

An Act to vest in trustees for The Principal and Councillors of Wesley College certain land formerly vested in trustees for The Warden and Fellows of Saint Paul's College; to declare the trusts upon which that land and certain other lands held by the trustees for such colleges shall be held; to create in favour of such trustees rights of way over certain lands; and for purposes [connected therewith.

BE

74407 201-

\*\*\*\*\*\*\*\*

**B**<sup>E</sup> it enacted by the Queen's Most Excellent Majesty, by and with the advice and consent of the Legislative Council and Legislative Assembly of New South Wales in Parliament assembled, and by the authority of 5 the same, as follows :--

1. This Act may be cited as the "University and Short title. College Lands (Saint Paul's College and Wesley College) Act, 1957."

2. (1) The land described in Schedule One to this Act Vesting of 10 is hereby vested in the trustees for Wesley College for an certain land in trustees estate in fee simple freed and discharged from all trusts for Wesley affecting the land immediately before the commencement College. of this Act.

(2) From and after the commencement of this Act Declaration 15 the trustees for Wesley College shall, notwithstanding of trusts any occurrence or transaction before such commencement, trustees for hold the land described in Schedule One to this Act Wesley together with the land described in the First Schedule to hold certain the indenture of subgrant mentioned in subsection four land.

20 of this section and the right of way over the land described in the Second Schedule to such indenture of subgrant upon the same trusts as those for the use and benefit of The Principal and Councillors of Wesley College in and by such indenture of subgrant declared

25 and subject to the same provisos and conditions (including, but without limiting the generality of the foregoing provisions of this subsection, the proviso or condition relating to the nomination or election of new trustees and the proviso or condition declaring the circumstances in

30 which the trusts for the use and benefit of The Principal and Councillors of Wesley College become void cease and determine) as those in such indenture of subgrant contained.

upon which College shall

(3)

## University and College Lands (Saint Paul's College and Wesley College).

(3) Notwithstanding anything in any instrument Creation of contained, the trustees for Wesley College shall have full right of way over right and liberty for themselves and their successors and certain land every person authorised by them and their successors and in favour of trustees 5 for The Principal and Councillors of Wesley College, for Wesley the Principal, Councillors, tutors, students, tradesmen, <sup>College</sup> sorvants and visitors of Wesley College at all times hand others. servants and visitors of Wesley College at all times by day or night with or without horses, cattle or other animals, carriages, motor cars or other vehicles of any 10 description to pass and repass along the land described in Schedule Two to this Act as a means of access to and from the right of way mentioned in subsection two of this section from and to the land which such trustees from time to time hold as trustees for The Principal and 15 Councillors of Wesley College.

(4) In this section-

"trustees for Wesley College" means the persons tion. who immediately before the commencement of this Act were the trustees of the land described in the First Schedule and of the right of way over the land described in the Second Schedule to the indenture of subgrant dated the eighth day of December, one thousand nine hundred and twenty-six, and made between The University of Sydney of the first part, The Honourable Sir William Portus Cullen, The Honourable Mr. Justice Philip Whistler Street, the Reverend Leslie Ernest Bennett, Ebenezer Frank Vickery. Esquire, and Frederick Cull, Esquire of the second part and The Principal and Councillors of Wesley College of the third part.

to Saint Paul's College and declaration - of trusts

(a) the indenture of subgrant mentioned in sub-of trusts section three of this section shall be read and land in construed as if the land subgranted by the modified subgrant is indenture to be held.

Interpreta-

20

25

35

30

<sup>3. (1)</sup> From and after the commencement of this Modification Act— dot in the commencement of this Modification of subgrant to Saint

University and College Lands (Saint Paul's College and Wesley College).

> indenture had been the land described in Schedule Three to this Act and as if the plan on the indenture had been omitted therefrom; and

(b) the trustees for Saint Paul's College shall, notwithstanding any occurrence or transaction before such commencement, hold the land described in Schedule Three to this Act upon the same trusts as those for the use and benefit of The Warden and Fellows of Saint Paul's College in and by such indenture of subgrant declared and subject to the same provisos and conditions (including, but without limiting the generality of the foregoing provisions of this paragraph, the proviso or condition relating to the nomination or election of new trustees and the proviso or condition declaring the circumstances in which the trusts for the use and benefit of The Warden and Fellows of Saint Paul's College become void cease and determine) as those in such indenture of subgrant contained.

(2) Notwithstanding anything in this Act or any Creation of other instrument contained, the trustees for Saint Paul's right of way College shall have full right and liberty for themselves land in and their successors and every person authorised by them favour of

25 and their successors and for The Warden and Fellows of Saint Paul's Saint Paul's College, the Warden, Fellows, tutors, College. students, tradesmen, servants and visitors of Saint Paul's College at all times by day or night with or without horses, cattle or other animals, carriages, motor cars or 30 other vehicles of any description to pass and repass along

the lands described in Schedules Four and Five to this Act as a means of access to and from Carillon Avenue from and to the land described in Schedule Three to this Act.

(3) In this section—

Interpreta-

"trustees for Saint Paul's College" means the tion. persons who immediately before the commencement of this Act were the trustees of the land described in the First Schedule to the indenture of

over certain

10

5

15

20

35

> of subgrant dated the twenty-ninth day of October, one thousand nine hundred and twentyfour, and made between the University of Sydney of the first part The Honourable Sir William Portus Cullen, The Honourable Mr. Justice Philip Whistler Street, Alfrey Becher Stewart White, Esquire, Francis Alfred Allison Russell, Esquire, and the Reverend Arthur Henry Garnsey of the second part and The Warden and Fellows of Saint Paul's College of the third part.

4. Except to the extent specified in subsection one of Saving. section three of this Act, nothing in this Act shall affect the provisions of section seven of the University and 15 College Lands and Victoria Park Act, 1924-1937.

### SCHEDULE ONE.

Sec. 2 (1)

Description of land divested from trustees for Saint Paul's College (2). and vested in trustees for Wesley College.

ALL THAT piece or parcel of land having an area of 1 rood 37 20 perches situate in the Parish of Petersham, County of Cumberland and State of New South Wales, being part of one hundred and twenty-six acres granted to the University of Sydney on the eighteenth day of January one thousand eight hundred and fifty-five, COM-MENCING at the north-eastern corner of land vested in the trustees

- 25 for Wesley College, and bounded thence on the south-west by a line bearing 169 degrees 27 minutes 30 seconds for 308 feet 7½ inches; thence on the south-east by lines bearing 24 degrees 41 minutes for 102 feet 6¾ inches, and 1 degree 41 minutes for 224 feet 8 inches to the northern boundary of land vested in trustees for Saint Paul's
- **30** College; and bounded thence on the north by part of that northern boundary of that last-mentioned land being a line bearing 262 degrees 17 minutes for 106 feet  $10\frac{1}{2}$  inches to the point of commencement, be the said several dimensions all a little more or less.

### SCHEDULE TWO.

Sec. 2 (3).

35 Description of site of right of way created in favour of trustees for Wesley College and others over land being part of Western Avenue.

ALL THAT piece or parcel of land having an area of 29<sup>1</sup>/<sub>2</sub> perches situate in the Parish of Petersham, County of Cumberland and State 40 of New South Wales, being part of one hundred and twenty-six acres granted

10

### University and College Lands (Saint Paul's College and Wesley College).

granted to the University of Sydney on the eighteenth day of January one thousand eight hundred and fifty-five, COMMENCING at a point on the north-western boundary of land vested in the trustees for Wesley College bearing 40 degrees 49 minutes 30 seconds and distant 54 feet from the westernmost corner of that land, and bounded thence on the south-east by part of that north-western boundary of land vested in the trustees for Wesley College, being a line bearing 40 degrees 49 minutes 30 seconds for 263 feet 1½ inches to the north-western corner of the land vested in the trustees for

5

20

- 10 Wesley College; thence on the north by the westerly prolongation of the northern boundary of the land vested in the trustees for Wesley College, being a line bearing 262 degrees 17 minutes for 49 feet 10 inches; thence on the north-west by a line bearing 220 degrees 49 minutes 30 seconds for 225 feet 94 inches; and bounded thence on 15 the centh west here line bearing 120 decrees 40 minutes 20 seconds
- 15 the south-west by a line bearing 130 degrees 49 minutes 30 seconds for 33 feet to the point of commencement, be the said several dimensions all a little more or less.

### SCHEDULE THREE.

Description of residue of land held by trustees for Saint Paul's Sec. 3 (1). College.

ALL THAT piece or parcel of land having an area of 14 acres 3 roods 23 perches situate in the Parish of Petersham, County of Cumberland and State of New South Wales being the whole of the land comprised in Crown Grant Registered Volume 1375 Folio 60 25 together with part of one hundred and twenty-six acres granted to the University of Sydney on the eighteenth day of January one thousand eight hundred and fifty-five, COMMENCING on the northwestern alignment of City Road (formerly known as Newtown Road), at a point bearing north-easterly and distant 89 feet 23 inches from

30 its intersection with the northern alignment of Carillon Avenue (formerly known as Saint Paul's Road) and bounded thence on part of the south-east by the north-western alignment of City Road ninety feet wide, being lines bearing 40 degrees 28 minutes 20 seconds for 307 feet 5<sup>1</sup>/<sub>2</sub> inches, and 38 degrees 45 minutes for 121 feet 6<sup>1</sup>/<sub>2</sub> inches;

35 thence on part of the north-east by a fenced line bearing 327 degrees 07 minutes for 55 feet 94 inches; thence on part of the south-east by a fenced line bearing 36 degrees 52 minutes for 95 feet 114 inches to a point which lies on the prolongation of the north-eastern side of a stone lodge; thence again on part of the north-east by a line

40 bearing 306 degrees 31 minutes for 158 feet 6 inches, and by a circularly curved line of 100 feet radius concave towards the east whose length is 79 feet 10<sup>1</sup>/<sub>2</sub> inches and whose chord bears 329 degrees 24 minutes for 77 feet 9<sup>1</sup>/<sub>4</sub> inches, and again by a straight line bearing 352 degrees 17 minutes for 277 feet 10<sup>1</sup>/<sub>4</sub> inches; thence on part of the

the north by a line bearing 262 degrees 17 minutes for 161 feet 8 inches; thence again on part of the north-east by a fenced line bearing 327 degrees 58 minutes for 180 feet; thence again on part of the north by a line bearing 262 degrees 17 minutes for 397 feet

- 5 11/2 inches to the north-eastern corner of the lands described in Schedule One to this Act; thence generally on the south-west by lines separating subject area from the lands described in Schedule One to this Act and Women's College land bearing 181 degrees 41 minutes for 224 feet 8 inches; 204 degrees 41 minutes for 102 feet 63 inches;
- 10 169 degrees 27 minutes 30 seconds for 461 feet 8½ inches (partly fenced); 149 degrees 41 minutes for 124 feet 9 inches; 169 degrees 04 minutes for 50 feet (along the edge of an eaves gutter); 81 degrees 12 minutes for 2 feet 4½ inches, and along a line in part fenced bearing 169 degrees 30 minutes for 118 feet 10 inches to the northern
- 15 alignment of Carillon Avenue aforesaid; thence on part of the south by that alignment bearing 88 degrees 16 minutes for 20 feet to the south-western corner of a stone pillar; thence on part of the northeast by a fenced line bearing 349 degrees 04 minutes for 121 feet 7 inches; thence again on part of the south by lines passing partly

20 along a fence, touching the north-western corner of a brick building and again passing along a fence bearing 87 degrees 27 minutes for 163 feet 94 inches; and 88 degrees 15 minutes 40 seconds for 253 feet 13 inches and bounded thence again on part of the west by a fenced line being the eastern boundary of land comprised in Crown Grant

25 Registered Volume 2352 Folio 207, bearing 174 degrees 31 minutes for 56 feet 5 inches to the point of commencement, be the said several dimensions all a little more or less.

## SCHEDULE FOUR.

Sec. 3 (2).

Description of site of right of way created in favour of trustees for 30 Saint Paul's College and others over part of Wesley College land.

ALL THAT piece or parcel of land, in the Parish of Petersham, County of Cumberland and State of New South Wales, being part of one hundred and twenty-six acres granted to the University of Sydney on the eighteenth day of January one thousand eight 35 hundred and fifty-five, COMMENCING at the north-eastern corner of the land described in Schedule One to this Act and bounded thence

- on the north partly by the northern boundary of the land described in Schedule One to this Act and partly by the northern boundary of Wesley College land being a line bearing 262 degrees 17 minutes for 40 155 feet 64 inches to the south-eastern side of a private roadway
- known as Western Avenue; thence on the north-west by that side of Western Avenue bearing 220 degrees 49 minutes 30 seconds for 30 feet 21 inches; thence on the south by lines bearing and distant respectively

respectively 82 degrees 17 minutes for 72 feet 3 inches, and 87 degrees 44 minutes for 101 feet 51 inches to the boundary between land described in Schedule One to this Act and Saint Paul's College land; and bounded thence on the east by part of that boundary being a line bearing 1 degree 41 minutes for 30 feet to the point of commencement, be the said several dimensions all a little more or less.

### SCHEDULE FIVE.

Sec. 3 (2).

Description of site of right of way created in favour of trustees for Saint Paul's College and others over land being part of Western Avenue.

ALL THAT piece or parcel of land having an area of 3 roods 15½ perches situate in the Parish of Petersham, County of Cumberland and State of New South Wales, being part of one hundred and

- twenty-six acres granted to the University of Sydney on the eighteenth 15 day of January one thousand eight hundred and fifty-five, COM-MENCING on the northern alignment of Carillon Avenue (formerly known as Saint Paul's Road) at the south-western corner of the Women's College land, being a point bearing 268 degrees 16 minutes and distant 706 feet  $2\frac{1}{2}$  inches from the intersection of that alignment
- 20 with the western alignment of City Road and bounded thence on the east by the western boundary of the Women's College land, and by the western boundary of the Wesley College land being a line bearing 349 degrees 26 minutes for 808 feet; thence on the south-east by the north-western boundary of the Wesley College land being a line in
- 25 part fenced bearing 40 degrees 49 minutes 30 seconds for 317 feet 11 inches to the north-western corner of the Wesley College land; thence on the north by the westerly prolongation of the northern boundary of the Wesley College land bearing 262 degrees 17 minutes for 49 feet 10 inches; thence on the north-west by a line bearing
- 30 220 degrees 49 minutes 30 seconds for 295 feet  $7\frac{3}{4}$  inches; thence on the west by a line bearing 169 degrees 26 minutes for 818 feet 9 inches to the abovementioned northern alignment of Carillon Avenue; and bounded thence on the south by that alignment bearing 88 degrees 16 minutes for 33 feet  $4\frac{3}{4}$  inches to the point of commencement, be
- 35 the said several dimensions all a little more or less.

10

Sydney: A. H. Pettifer, Government Printer-1957.

BH is enacted by the Queen's Most Excellent Majesty, BH is enacted by the advice and consent of the Leyisative Council and Legislative Assembly of New Fouth Vales in Parliament accombled, and by the antiontry of the same as follows:---

 This Net purp be cited as the "Chiversity and secture College Lands (Saint Fund's College and Wesley College) Association

No. , 1957.

# A BILL

To vest in trustees for The Principal and Councillors of Wesley College certain land formerly vested in trustees for The Warden and Fellows of Saint Paul's College; to declare the trusts upon which that land and certain other lands held by the trustees for such colleges shall be held; to create in favour of such trustees rights of way over certain lands; and for purposes connected therewith.

[MR. HEFFRON;-13 March, 1957.]

74407 201-

BE

250

B<sup>E</sup> it enacted by the Queen's Most Excellent Majesty, by and with the advice and consent of the Legislative Council and Legislative Assembly of New South Wales in Parliament assembled, and by the authority of 5 the same, as follows :---

1. This Act may be cited as the "University and Short title. College Lands (Saint Paul's College and Wesley College) Act, 1957."

2. (1) The land described in Schedule One to this Act Vesting of 10 is hereby vested in the trustees for Wesley College for an certain land in trustees estate in fee simple freed and discharged from all trusts for Wesley College. affecting the land immediately before the commencement of this Act.

(2) From and after the commencement of this Act Declaration 15 the trustees for Wesley College shall, notwithstanding of trusts upon which any occurrence or transaction before such commencement, trustees for hold the land described in Schedule One to this Act Wesley College shall together with the land described in the First Schedule to hold certain land. the indenture of subgrant mentioned in subsection four

20 of this section and the right of way over the land described in the Second Schedule to such indenture of subgrant upon the same trusts as those for the use and benefit of The Principal and Councillors of Wesley College in and by such indenture of subgrant declared

25 and subject to the same provisos and conditions (including, but without limiting the generality of the foregoing provisions of this subsection, the proviso or condition relating to the nomination or election of new trustees and the proviso or condition declaring the circumstances in

30 which the trusts for the use and benefit of The Principal and Councillors of Wesley College become void cease and determine) as those in such indenture of subgrant contained.

University and College Lands (Saint Paul's College and Wesley College).

(3) Notwithstanding anything in any instrument Creation of contained, the trustees for Wesley College shall have full right of way over right and liberty for themselves and their successors and certain land every person authorised by them and their successors and in favour of trustees

5 for The Principal and Councillors of Wesley College, for Wesley the Principal, Councillors, tutors, students, tradesmen, College and others. servants and visitors of Wesley College at all times by day or night with or without horses, cattle or other animals, carriages, motor cars or other vehicles of any

10 description to pass and repass along the land described in Schedule Two to this Act as a means of access to and from the right of way mentioned in subsection two of this section from and to the land which such trustees from time to time hold as trustees for The Principal and

15 Councillors of Wesley College.

(4) In this section—

"trustees for Wesley College" means the persons who immediately before the commencement of this Act were the trustees of the land described in the First Schedule and of the right of way over the land described in the Second Schedule to the indenture of subgrant dated the eighth day of December, one thousand nine hundred and twenty-six, and made between The University of Sydney of the first part, The Honourable Sir William Portus Cullen, The Honourable Mr. Justice Philip Whistler Street, the Reverend Leslie Ernest Bennett, Ebenezer Frank Vickery, Esquire, and Frederick Cull, Esquire of the second part and The Principal and Councillors of Wesley College of the third part.

3. (1) From and after the commencement of this Modification of subgrant Actto Saint

(a) the indenture of subgrant mentioned in sub- of trusts section three of this section shall be read and land in construed as if the land subgranted by the modified indenture subgrant is to be held.

Interpretation.

Paul's College and declaration

35

20

25

30

1

> indenture had been the land described in Schedule Three to this Act and as if the plan on the indenture had been omitted therefrom; and

(b) the trustees for Saint Paul's College shall, notwithstanding any occurrence or transaction before such commencement, hold the land described in Schedule Three to this Act upon the same trusts as those for the use and benefit of The Warden and Fellows of Saint Paul's College in and by such indenture of subgrant declared and subject to the same provisos and conditions (including, but without limiting the generality of the foregoing provisions of this paragraph, the proviso or condition relating to the nomination or election of new trustees and the proviso or condition declaring the circumstances in which the trusts for the use and benefit of The Warden and Fellows of Saint Paul's College become void cease and determine) as those in such indenture of subgrant contained.

(2) Notwithstanding anything in this Act or any Creation of other instrument contained, the trustees for Saint Paul's right of way College shall have full right and liberty for themselves land in and their successors and every person authorised by them favour of 25 and their successors and for The Warden and Fellows of Saint Paul's Saint Paul's College, the Warden, Fellows, tutors, College. students, tradesmen, servants and visitors of Saint Paul's College at all times by day or night with or without horses, cattle or other animals, carriages, motor cars or 30 other vehicles of any description to pass and repass along the lands described in Schedules Four and Five to this

Act as a means of access to and from Carillon Avenue from and to the land described in Schedule Three to this Act.

(3) In this section—

Interpreta-

"trustees for Saint Paul's College" means the tion. persons who immediately before the commencement of this Act were the trustees of the land described in the First Schedule to the indenture of

over certain

15

10

5

the state

20

of subgrant dated the twenty-ninth day of October, one thousand nine hundred and twentyfour, and made between the University of Sydney of the first part The Honourable Sir William Portus Cullen, The Honourable Mr. Justice Philip Whistler Street, Alfrey Becher Stewart White, Esquire, Francis Alfred Allison Russell, Esquire, and the Reverend Arthur Henry Garnsey of the second part and The Warden and Fellows of Saint Paul's College of the third part.

4. Except to the extent specified in subsection one of Saving. section three of this Act, nothing in this Act shall affect the provisions of section seven of the University and 15 College Lands and Victoria Park Act, 1924-1937.

### SCHEDULE ONE.

Description of land divested from trustees for Saint Paul's College (2). and vested in trustees for Wesley College.

ALL THAT piece or parcel of land having an area of 1 rood 37 20 perches situate in the Parish of Petersham, County of Cumberland and State of New South Wales, being part of one hundred and twenty-six acres granted to the University of Sydney on the eighteenth day of January one thousand eight hundred and fifty-five, COM-MENCING at the north-eastern corner of land vested in the trustees

- 25 for Wesley College, and bounded thence on the south-west by a line bearing 169 degrees 27 minutes 30 seconds for 308 feet 7½ inches; thence on the south-east by lines bearing 24 degrees 41 minutes for 102 feet 6¾ inches, and 1 degree 41 minutes for 224 feet 8 inches to the northern boundary of land vested in trustees for Saint Paul's
- 30 College; and bounded thence on the north by part of that northern boundary of that last-mentioned land being a line bearing 262 degrees 17 minutes for 106 feet 10½ inches to the point of commencement, be the said several dimensions all a little more or less.

### SCHEDULE TWO.

Sec. 2 (3).

35 Description of site of right of way created in favour of trustees for Wesley College and others over land being part of Western Avenue.

ALL THAT piece or parcel of land having an area of 29½ perches situate in the Parish of Petersham, County of Cumberland and State 40 of New South Wales, being part of one hundred and twenty-six acres granted

10

5

granted to the University of Sydney on the eighteenth day of January one thousand eight hundred and fifty-five, COMMENCING at a point on the north-western boundary of land vested in the trustees for Wesley College bearing 40 degrees 49 minutes 30 seconds and distant 54 feet from the westernmost corner of that land, and bounded thence on the south-east by part of that north-western

boundary of land vested in the trustees for Wesley College, being a line bearing 40 degrees 49 minutes 30 seconds for 263 feet 11 inches to the north-western corner of the land vested in the trustees for

- 10 Wesley College; thence on the north by the westerly prolongation of the northern boundary of the land vested in the trustees for Wesley College, being a line bearing 262 degrees 17 minutes for 49 feet 10 inches; thence on the north-west by a line bearing 220 degrees 49 minutes 30 seconds for 225 feet 94 inches; and bounded thence on
- 15 the south-west by a line bearing 130 degrees 49 minutes 30 seconds for 33 feet to the point of commencement, be the said several dimensions all a little more or less.

### SCHEDULE THREE.

Sec. 3 (1). Description of residue of land held by trustees for Saint Paul's College.

20

5

ALL THAT piece or parcel of land having an area of 14 acres 3 roods 23 perches situate in the Parish of Petersham, County of Cumberland and State of New South Wales being the whole of the land comprised in Crown Grant Registered Volume 1375 Folio 60 25 together with part of one hundred and twenty-six acres granted to

the University of Sydney on the eighteenth day of January one thousand eight hundred and fifty-five, COMMENCING on the northwestern alignment of City Road (formerly known as Newtown Road), at a point bearing north-easterly and distant 89 feet 23 inches from

30 its intersection with the northern alignment of Carillon Avenue (formerly known as Saint Paul's Road) and bounded thence on part of the south-east by the north-western alignment of City Road ninety feet wide, being lines bearing 40 degrees 28 minutes 20 seconds for 307 feet 51 inches, and 38 degrees 45 minutes for 121 feet 61 inches;

35 thence on part of the north-east by a fenced line bearing 327 degrees 07 minutes for 55 feet 91 inches; thence on part of the south-east by a fenced line bearing 36 degrees 52 minutes for 95 feet 114 inches to a point which lies on the prolongation of the north-eastern side of a stone lodge; thence again on part of the north-east by a line

40 bearing 306 degrees 31 minutes for 158 feet 6 inches, and by a circularly curved line of 100 feet radius concave towards the east whose length is 79 feet 101 inches and whose chord bears 329 degrees 24 minutes for 77 feet 91 inches, and again by a straight line bearing 352 degrees 17 minutes for 277 feet 101 inches; thence on part of the

the north by a line bearing 262 degrees 17 minutes for 161 feet 8 inches; thence again on part of the north-east by a fenced line bearing 327 degrees 58 minutes for 180 feet; thence again on part of the north by a line bearing 262 degrees 17 minutes for 397 feet

- 5 1½ inches to the north-eastern corner of the lands described in Schedule One to this Act; thence generally on the south-west by lines separating subject area from the lands described in Schedule One to this Act and Women's College land bearing 181 degrees 41 minutes for 224 feet 8 inches; 204 degrees 41 minutes for 102 feet 63 inches;
- 10 169 degrees 27 minutes 30 seconds for 461 feet 8½ inches (partly fenced); 149 degrees 41 minutes for 124 feet 9 inches; 169 degrees 04 minutes for 50 feet (along the edge of an eaves gutter); 81 degrees 12 minutes for 2 feet 4½ inches, and along a line in part fenced bearing 169 degrees 30 minutes for 118 feet 10 inches to the northern
- 15 alignment of Carillon Avenue aforesaid; thence on part of the south by that alignment bearing 88 degrees 16 minutes for 20 feet to the south-western corner of a stone pillar; thence on part of the northeast by a fenced line bearing 349 degrees 04 minutes for 121 feet 7 inches; thence again on part of the south by lines passing partly
- 20 along a fence, touching the north-western corner of a brick building and again passing along a fence bearing 87 degrees 27 minutes for 163 feet 94 inches; and 88 degrees 15 minutes 40 seconds for 253 feet 13 inches and bounded thence again on part of the west by a fenced line being the eastern boundary of land comprised in Crown Grant
- 25 Registered Volume 2352 Folio 207, bearing 174 degrees 31 minutes for 56 feet 5 inches to the point of commencement, be the said several dimensions all a little more or less.

### SCHEDULE FOUR.

Sec. 3 (2).

Description of site of right of way created in favour of trustees for 30 Saint Paul's College and others over part of Wesley College land.

ALL THAT piece or parcel of land, in the Parish of Petersham, County of Cumberland and State of New South Wales, being part of one hundred and twenty-six acres granted to the University of Sydney on the eighteenth day of January one thousand eight

35 hundred and fifty-five, COMMENCING at the north-eastern corner of the land described in Schedule One to this Act and bounded thence on the north partly by the northern boundary of the land described in Schedue One to this Act and partly by the northern boundary of Wesley College land being a line bearing 262 degrees 17 minutes for

40 155 feet 6<sup>1</sup>/<sub>4</sub> inches to the south-eastern side of a private roadway known as Western Avenue; thence on the north-west by that side of Western Avenue bearing 220 degrees 49 minutes 30 seconds for 30 feet 2<sup>1</sup>/<sub>4</sub> inches; thence on the south by lines bearing and distant respectively

#### , 1957. Act No.

### University and College Lands (Saint Paul's College and Wesley College).

respectively 82 degrees 17 minutes for 72 feet 3 inches, and 87 degrees 44 minutes for 101 feet 54 inches to the boundary between land described in Schedule One to this Act and Saint Paul's College land; and bounded thence on the east by part of that boundary being a line

5

### bearing 1 degree 41 minutes for 30 feet to the point of commencement, be the said several dimensions all a little more or less.

### SCHEDULE FIVE.

Sec. 3 (2).

Description of site of right of way created in favour of trustees for Saint Paul's College and others over land being part of Western 10 Avenue.

ALL THAT piece or parcel of land having an area of 3 roods 15<sup>1</sup>/<sub>2</sub> perches situate in the Parish of Petersham, County of Cumberland and State of New South Wales, being part of one hundred and twenty-six acres granted to the University of Sydney on the eighteenth

- 15 day of January one thousand eight hundred and fifty-five, COM-MENCING on the northern alignment of Carillon Avenue (formerly known as Saint Paul's Road) at the south-western corner of the Women's College land, being a point bearing 268 degrees 16 minutes and distant 706 feet 21 inches from the intersection of that alignment
- 20 with the western alignment of City Road and bounded thence on the east by the western boundary of the Women's College land, and by the western boundary of the Wesley College land being a line bearing 349 degrees 26 minutes for 808 feet; thence on the south-east by the north-western boundary of the Wesley College land being a line in
- 25 part fenced bearing 40 degrees 49 minutes 30 seconds for 317 feet 12 inches to the north-western corner of the Wesley College land; thence on the north by the westerly prolongation of the northern boundary of the Wesley College land bearing 262 degrees 17 minutes for 49 feet 10 inches; thence on the north-west by a line bearing
- 30 220 degrees 49 minutes 30 seconds for 295 feet 7<sup>3</sup>/<sub>4</sub> inches; thence on the west by a line bearing 169 degrees 26 minutes for 818 feet 9 inches to the abovementioned northern alignment of Carillon Avenue; and bounded thence on the south by that alignment bearing 88 degrees 16 minutes for 33 feet 4<sup>3</sup>/<sub>4</sub> inches to the point of commencement, be
- 35 the said several dimensions all a little more or less.

Sydney: J. H. Pettifer, Government Printer-1957.

# UNIVERSITY AND COLLEGE LANDS (SAINT PAUL'S COLLEGE AND WESLEY COLLEGE) BILL, 1957.

### **EXPLANATORY NOTE.**

THE objects of this Bill are-

- (1) to vest in trustees for Wesley College certain land formerly vested in trustees for Saint Paul's College;
- (2) to provide that-
  - (a) the land so vested together with the land and right of way formerly granted by The University of Sydney to trustees for Wesley College shall be held upon the same trusts as those upon which such lastmentioned land and right of way were originally held by such trustees; and
  - (b) the residue of the land formerly granted by The University of Sydney to trustees for Saint Paul's College shall be held upon the same trusts as those upon which the whole of that land was originally held by such trustees;
- (3) to create-
  - (a) a right of way in favour of the trustees for Saint Paul's College and other persons over certain land vested in trustees for Wesley College; and
  - (b) rights of way in favour of the trustees for the two colleges aforesaid and other persons over certain lands vested in The University of Sydney;
- (4) to make provision consequent upon and ancillary to the foregoing.
- 74407 201-

# UNIVERSITY AND COLLEGE LANDS (MANT PAUL'S COLLEGE AND WESLEY COLLEGE) BILL, 1957.

#### ATOM TROLAM LINES

and a second second ship bill are set in a second second in the second second in the second in territory and the second sec

PROOF

No. , 1957.

# A BILL

To vest in trustees for The Principal and Councillors of Wesley College certain land formerly vested in trustees for The Warden and Fellows of Saint Paul's College; to declare the trusts upon which that land and certain other lands held by the trustees for such colleges shall be held; to create in favour of such trustees rights of way over certain lands; and for purposes connected therewith.

[MR. HEFFRON;-13 March, 1957.]

74407 201-

 $\mathbf{BE}$ 

B<sup>E</sup> it enacted by the Queen's Most Excellent Majesty, by and with the advice and consent of the Legislative Council and Legislative Assembly of New South Wales in Parliament assembled, and by the authority of 5 the same, as follows :---

1. This Act may be cited as the "University and Short title. College Lands (Saint Paul's College and Wesley College) Act. 1957."

2. (1) The land described in Schedule One to this Act Vesting of 10 is hereby vested in the trustees for Wesley College for an in trustees estate in fee simple freed and discharged from all trusts for Wesley affecting the land immediately before the commencement College. of this Act.

(2) From and after the commencement of this Act Declaration 15 the trustees for Wesley College shall, notwithstanding of trusts upon which any occurrence or transaction before such commencement, trustees for hold the land described in Schedule One to this Act Wesley College shall together with the land described in the First Schedule to hold certain the indenture of subgrant mentioned in subsection four land.

20 of this section and the right of way over the land described in the Second Schedule to such indenture of subgrant upon the same trusts as those for the use and benefit of The Principal and Councillors of Wesley College in and by such indenture of subgrant declared

25 and subject to the same provisos and conditions (including, but without limiting the generality of the foregoing provisions of this subsection, the proviso or condition relating to the nomination or election of new trustees and the proviso or condition declaring the circumstances in

30 which the trusts for the use and benefit of The Principal and Councillors of Wesley College become void cease and determine) as those in such indenture of subgrant contained.

#### University and College Lands (Saint Paul's College and Wesley College).

(3) Notwithstanding anything in any instrument Creation of contained, the trustees for Wesley College shall have full right of way over right and liberty for themselves and their successors and certain land

every person authorised by them and their successors and in favour of trustees 5 for The Principal and Councillors of Wesley College, for Wesley the Principal, Councillors, tutors, students, tradesmen, <sup>College</sup> servants and visitors of Wesley College at all times by day or night with or without horses, cattle or other animals, carriages, motor cars or other vehicles of any

10 description to pass and repass along the land described in Schedule Two to this Act as a means of access to and from the right of way mentioned in subsection two of this section from and to the land which such trustees from time to time hold as trustees for The Principal and
15 Councillors of Wesley College.

(4) In this section—

tion. "trustees for Wesley College" means the persons who immediately before the commencement of this Act were the trustees of the land described in the First Schedule and of the right of way over the land described in the Second Schedule to the indenture of subgrant dated the eighth day of December, one thousand nine hundred and twenty-six, and made between The University of Sydney of the first part, The Honourable Sir William Portus Cullen, The Honourable Mr. Justice Philip Whistler Street, the Reverend Leslie Ernest Bennett, Ebenezer Frank Vickery, Esquire, and Frederick Cull, Esquire of the second part and The Principal and Councillors of Wesley College of the third part.

3. (1) From and after the commencement of this Modification Act— to Saint

Paul's College and declaration

Interpreta-

and have 24

(a) the indenture of subgrant mentioned in sub-of trusts section three of this section shall be read and land in construed as if the land subgranted by the modified subgrant is indenture to be held.

20

25

30

University and College Lands (Saint Paul's College and Wesley College).

> indenture had been the land described in Schedule Three to this Act and as if the plan on the indenture had been omitted therefrom; and

(b) the trustees for Saint Paul's College shall, notwithstanding any occurrence or transaction before such commencement, hold the land described in Schedule Three to this Act upon the same trusts as those for the use and benefit of The Warden and Fellows of Saint Paul's College in and by such indenture of subgrant declared and subject to the same provisos and conditions (including, but without limiting the generality of the foregoing provisions of this paragraph, the proviso or condition relating to the nomination or election of new trustees and the proviso or condition declaring the circumstances in which the trusts for the use and benefit of The Warden and Fellows of Saint Paul's College become void cease and determine) as those in such indenture of subgrant contained.

trustees for

(2) Notwithstanding anything in this Act or any Creation of other instrument contained, the trustees for Saint Paul's right of way College shall have full right and liberty for themselves land in and their successors and every person authorised by them favour of 25 and their successors and for The Warden and Fellows of Saint Paul's

Saint Paul's College, the Warden, Fellows, tutors, College. students, tradesmen, servants and visitors of Saint Paul's College at all times by day or night with or without horses, cattle or other animals, carriages, motor cars or 30 other vehicles of any description to pass and repass along the lands described in Schedules Four and Five to this

Act as a means of access to and from Carillon Avenue from and to the land described in Schedule Three to this Act.

Interpreta-

35

- (3) In this section—
- "trustees for Saint Paul's College" means the tion. persons who immediately before the commencement of this Act were the trustees of the land described in the First Schedule to the indenture of

4

10

5

15

of subgrant dated the twenty-ninth day of October, one thousand nine hundred and twentyfour, and made between the University of Sydney of the first part The Honourable Sir William Portus Cullen, The Honourable Mr. Justice Philip Whistler Street, Alfrey Becher Stewart White, Esquire, Francis Alfred Allison Russell, Esquire, and the Reverend Arthur Henry Garnsey of the second part and The Warden and Fellows of Saint Paul's College of the third part.

4. Except to the extent specified in subsection one of Saving. section three of this Act, nothing in this Act shall affect the provisions of section seven of the University and

15 College Lands and Victoria Park Act, 1924-1937.

5

10

#### SCHEDULE ONE.

Sec. 2 (1)

Description of land divested from trustees for Saint Paul's College (2). and vested in trustees for Wesley College.

ALL THAT piece or parcel of land having an area of 1 rood 37 20 perches situate in the Parish of Petersham, County of Cumberland and State of New South Wales, being part of one hundred and twenty-six acres granted to the University of Sydney on the eighteenth day of January one thousand eight hundred and fifty-five, COM-MENCING at the north-eastern corner of land vested in the trustees

- 25 for Wesley College, and bounded thence on the south-west by a line bearing 169 degrees 27 minutes 30 seconds for 308 feet  $7\frac{1}{2}$  inches; thence on the south-east by lines bearing 24 degrees 41 minutes for 102 feet  $6\frac{3}{4}$  inches, and 1 degree 41 minutes for 224 feet 8 inches to the northern boundary of land vested in trustees for Saint Paul's
- **30** College; and bounded thence on the north by part of that northern boundary of that last-mentioned land being a line bearing 262 degrees 17 minutes for 106 feet  $10\frac{1}{2}$  inches to the point of commencement, be the said several dimensions all a little more or less.

#### SCHEDULE TWO.

Sec. 2 (3).

35 Description of site of right of way created in favour of trustees for Wesley College and others over land being part of Western Avenue.

ALL THAT piece or parcel of land having an area of 29½ perches situate in the Parish of Petersham, County of Cumberland and State 40 of New South Wales, being part of one hundred and twenty-six acres granted

granted to the University of Sydney on the eighteenth day of January one thousand eight hundred and fifty-five, COMMENCING at a point on the north-western boundary of land vested in the trustees for Wesley College bearing 40 degrees 49 minutes 30 seconds

- 5 and distant 54 feet from the westernmost corner of that land, and bounded thence on the south-east by part of that north-western boundary of land vested in the trustees for Wesley College, being a line bearing 40 degrees 49 minutes 30 seconds for 263 feet 1<sup>1</sup>/<sub>2</sub> inches to the north-western corner of the land vested in the trustees for
- 10 Wesley College; thence on the north by the westerly prolongation of the northern boundary of the land vested in the trustees for Wesley College, being a line bearing 262 degrees 17 minutes for 49 feet 10 inches; thence on the north-west by a line bearing 220 degrees 49 minutes 30 seconds for 225 feet 94 inches; and bounded thence on
- 15 the south-west by a line bearing 130 degrees 49 minutes 30 seconds for 33 feet to the point of commencement, be the said several dimensions all a little more or less.

#### SCHEDULE THREE.

Description of residue of land held by trustees for Saint Paul's Sec. 3 (1). College.

 $\mathbf{20}$ 

ALL THAT piece or parcel of land having an area of 14 acres 3 roods 23 perches situate in the Parish of Petersham, County of Cumberland and State of New South Wales being the whole of the land comprised in Crown Grant Registered Volume 1375 Folio 60

25 together with part of one hundred and twenty-six acres granted to the University of Sydney on the eighteenth day of January one thousand eight hundred and fifty-five, COMMENCING on the northwestern alignment of City Road (formerly known as Newtown Road), at a point bearing north-easterly and distant 89 feet 2<sup>3</sup>/<sub>4</sub> inches from

30 its intersection with the northern alignment of Carillon Avenue (formerly known as Saint Paul's Road) and bounded thence on part of the south-east by the north-western alignment of City Road ninety feet wide, being lines bearing 40 degrees 28 minutes 20 seconds for 307 feet 5<sup>1</sup>/<sub>2</sub> inches, and 38 degrees 45 minutes for 121 feet 6<sup>1</sup>/<sub>2</sub> inches;

- 35 thence on part of the north-east by a fenced line bearing 327 degrees 07 minutes for 55 feet 91 inches; thence on part of the south-east by a fenced line bearing 36 degrees 52 minutes for 95 feet 111 inches to a point which lies on the prolongation of the north-eastern side of a stone lodge; thence again on part of the north-east by a line
- 40 bearing 306 degrees 31 minutes for 158 feet 6 inches, and by a circularly curved line of 100 feet radius concave towards the east whose length is 79 feet 10½ inches and whose chord bears 329 degrees 24 minutes for 77 feet 9½ inches, and again by a straight line bearing 352 degrees 17 minutes for 277 feet 10½ inches; thence on part of the

the north by a line bearing 262 degrees 17 minutes for 161 feet 8 inches; thence again on part of the north-east by a fenced line bearing 327 degrees 58 minutes for 180 feet; thence again on part of the north by a line bearing 262 degrees 17 minutes for 397 feet  $1\frac{1}{2}$  inches to the north-eastern corner of the lands described in Schedule One to this Act; thence generally on the south-west by lines

5

- separating subject area from the lands described in Schedule One to this Act and Women's College land bearing 181 degrees 41 minutes for 224 feet 8 inches; 204 degrees 41 minutes for 102 feet 6<sup>3</sup>/<sub>4</sub> inches;
- 10 169 degrees 27 minutes 30 seconds for 461 feet 8½ inches (partly fenced); 149 degrees 41 minutes for 124 feet 9 inches; 169 degrees 04 minutes for 50 feet (along the edge of an eaves gutter); 81 degrees 12 minutes for 2 feet 4½ inches, and along a line in part fenced bearing 169 degrees 30 minutes for 118 feet 10 inches to the northern
- 15 alignment of Carillon Avenue aforesaid; thence on part of the south by that alignment bearing 88 degrees 16 minutes for 20 feet to the south-western corner of a stone pillar; thence on part of the northeast by a fenced line bearing 349 degrees 04 minutes for 121 feet 7 inches; thence again on part of the south by lines passing partly
- 20 along a fence, touching the north-western corner of a brick building and again passing along a fence bearing 87 degrees 27 minutes for 163 feet 94 inches; and 88 degrees 15 minutes 40 seconds for 253 feet 13 inches and bounded thence again on part of the west by a fenced line being the eastern boundary of land comprised in Crown Grant
- 25 Registered Volume 2352 Folio 207, bearing 174 degrees 31 minutes for 56 feet 5 inches to the point of commencement, be the said several dimensions all a little more or less.

#### SCHEDULE FOUR.

Sec. 3 (2).

Description of site of right of way created in favour of trustees for 30 Saint Paul's College and others over part of Wesley College land.

ALL THAT piece or parcel of land, in the Parish of Petersham, County of Cumberland and State of New South Wales, being part of one hundred and twenty-six acress granted to the University of Sydney on the eighteenth day of January one thousand eight

- 35 hundred and fifty-five, COMMENCING at the north-eastern corner of the land described in Schedule One to this Act and bounded thence on the north partly by the northern boundary of the land described in Schedue One to this Act and partly by the northern boundary of Wesley College land being a line bearing 262 degrees 17 minutes for
- 40 155 feet 61 inches to the south-eastern side of a private roadway known as Western Avenue; thence on the north-west by that side of Western Avenue bearing 220 degrees 49 minutes 30 seconds for 30 feet 21 inches; thence on the south by lines bearing and distant respectively

respectively 82 degrees 17 minutes for 72 feet 3 inches, and 87 degrees 44 minutes for 101 feet 54 inches to the boundary between land described in Schedule One to this Act and Saint Paul's College land; and bounded thence on the east by part of that boundary being a line bearing 1 degree 41 minutes for 30 feet to the point of commencement, be the said several dimensions all a little more or less.

5

10

#### SCHEDULE FIVE.

Sec. 3 (2).

Description of site of right of way created in favour of trustees for Saint Paul's College and others over land being part of Western Avenue.

ALL THAT piece or parcel of land having an area of 3 roods  $15\frac{1}{2}$  perches situate in the Parish of Petersham, County of Cumberland and State of New South Wales, being part of one hundred and twenty-six acres granted to the University of Sydney on the eighteenth

- 15 day of January one thousand eight hundred and fifty-five, COM-MENCING on the northern alignment of Carillon Avenue (formerly known as Saint Paul's Road) at the south-western corner of the Women's College land, being a point bearing 268 degrees 16 minutes and distant 706 feet 2½ inches from the intersection of that alignment
- 20 with the western alignment of City Road and bounded thence on the east by the western boundary of the Women's College land, and by the western boundary of the Wesley College land being a line bearing 349 degrees 26 minutes for 808 feet; thence on the south-east by the north-western boundary of the Wesley College land being a line in
- 25 part fenced bearing 40 degrees 49 minutes 30 seconds for 317 feet  $1\frac{1}{2}$  inches to the north-western corner of the Wesley College land; thence on the north by the westerly prolongation of the northern boundary of the Wesley College land bearing 262 degrees 17 minutes for 49 feet 10 inches; thence on the north-west by a line bearing
- 30 220 degrees 49 minutes 30 seconds for 295 feet 7<sup>3</sup>/<sub>4</sub> inches; thence on the west by a line bearing 169 degrees 26 minutes for 818 feet 9 inches to the abovementioned northern alignment of Carillon Avenue; and bounded thence on the south by that alignment bearing 88 degrees 16 minutes for 33 feet 4<sup>3</sup>/<sub>4</sub> inches to the point of commencement, be
- 35 the said several dimensions all a little more or less.

Sydney: A. H. Pettifer, Government Printer-1957.

## New South Wales



ANNO SEXTO

## ELIZABETHÆ II REGINÆ

## Act No. 16, 1957.

\*\*\*\*\*\*\*\*\*\*\*\*\*

An Act to vest in trustees for The Principal and Councillors of Wesley College certain land formerly vested in trustees for The Warden and Fellows of Saint Paul's College; to declare the trusts upon which that land and certain other lands held by the trustees for such colleges shall be held; to create in favour of such trustees rights of way over certain lands; and for purposes connected therewith. [Assented to, 12th April, 1957.]

86595

[4d.]

BE

**B**<sup>E</sup> it enacted by the Queen's Most Excellent Majesty, by and with the advice and consent of the Legislative Council and Legislative Assembly of New South Wales in Parliament assembled, and by the authority of the same, as follows :—

Short title and commencement. 1. (1) This Act may be cited as the "University and College Lands (Saint Paul's College and Wesley College) Act, 1957."

(2) This Act shall commence upon a day to be appointed by the Governor and notified by proclamation published in the Gazette.

Vesting of certain land in trustees for Wesley College. 2. (1) The land described in Schedule One to this Act is hereby vested in the trustees for Wesley College for an estate in fee simple freed and discharged from all trusts affecting the land immediately before the commencement of this Act.

Declaration of trusts upon which trustees for Wesley College shall hold certain land.

(2) From and after the commencement of this Act the trustees for Wesley College shall, notwithstanding any occurrence or transaction before such commencement. hold the land described in Schedule One to this Act together with the land described in the First Schedule to the indenture of subgrant mentioned in subsection four of this section and the right of way over the land described in the Second Schedule to such indenture of subgrant upon the same trusts as those for the use and benefit of The Principal and Councillors of Wesley College in and by such indenture of subgrant declared and subject to the same provisos and conditions (including, but without limiting the generality of the foregoing provisions of this subsection, the proviso or condition relating to the nomination or election of new trustees and the proviso or condition declaring the circumstances in which the trusts for the use and benefit of The Principal and Councillors of Wesley College become void cease and as those in such indenture of subgrant determine) contained.

(3)

University and College Lands (Saint Paul's College and Wesley College).

(3) Notwithstanding anything in any instrument Creation of contained, the trustees for Wesley College shall have full right of right and liberty for themselves and their successors and certain land every person authorised by them and their successors and in favour for The Principal and Councillors of Wesley College, for Wesley the Principal, Councillors, tutors, students, tradesmen, College and others. servants and visitors of Wesley College at all times by day or night with or without horses, cattle or other animals, carriages, motor cars or other vehicles of any description to pass and repass along the land described in Schedule Two to this Act as a means of access to and from the right of way mentioned in subsection two of this section from and to the land which such trustees from time to time hold as trustees for The Principal and Councillors of Wesley College.

(4) In this section—

×

"trustees for Wesley College" means the persons who immediately before the commencement of this Act were the trustees of the land described in the First Schedule and of the right of way over the land described in the Second Schedule to the indenture of subgrant dated the eighth day of December, one thousand nine hundred and twenty-six, and made between The University of Sydney of the first part, The Honourable Sir William Portus Cullen, The Honourable Mr. Justice Philip Whistler Street, the Reverend Leslie Ernest Bennett, Ebenezer Frank Vickery, Esquire, and Frederick Cull, Esquire of the second part and The Principal and Councillors of Wesley College of the third part.

3. (1) From and after the commencement of this Modification Act-

of subgrant to Saint Paul's College and declaration subgrant is to be held.

(a) the indenture of subgrant mentioned in sub- of trusts section three of this section shall be read and land in construed as if the land subgranted by the modified indenture

Interpretation.

of trustees

University and College Lands (Saint Paul's College and Wesley College).

> indenture had been the land described in Schedule Three to this Act and as if the plan on the indenture had been omitted therefrom; and

(b) the trustees for Saint Paul's College shall, notwithstanding any occurrence or transaction before such commencement, hold the land described in Schedule Three to this Act upon the same trusts as those for the use and benefit of The Warden and Fellows of Saint Paul's College in and by such indenture of subgrant declared and subject to the same provisos and conditions (including, but without limiting the generality of the foregoing provisions of this paragraph, the proviso or condition relating to the nomination or election of new trustees and the proviso or condition declaring the circumstances in which the trusts for the use and benefit of The Warden and Fellows of Saint Paul's College become void cease and determine) as those in such indenture of subgrant contained.

Creation of right of way over certain land in favour of trustees for Saint Paul's College.

(2) Notwithstanding anything in this Act or any other instrument contained, the trustees for Saint Paul's College shall have full right and liberty for themselves and their successors and every person authorised by them and their successors and for The Warden and Fellows of Saint Paul's College, the Warden, Fellows, tutors, students, tradesmen, servants and visitors of Saint Paul's College at all times by day or night with or without horses, cattle or other animals, carriages, motor cars or other vehicles of any description to pass and repass along the lands described in Schedules Four and Five to this Act as a means of access to and from Carillon Avenue from and to the land described in Schedule Three to this Act.

Interpretation. (3) In this section—

"trustees for Saint Paul's College" means the persons who immediately before the commencement of this Act were the trustees of the land described in the First Schedule to the indenture

of

University and College Lands (Saint Paul's College and Wesley College).

> of subgrant dated the twenty-ninth day of October, one thousand nine hundred and twentyfour, and made between the University of Sydney of the first part The Honourable Sir William Portus Cullen, The Honourable Mr. Justice Philip Whistler Street, Alfrey Becher Stewart White, Esquire, Francis Alfred Allison Russell, Esquire, and the Reverend Arthur Henry Garnsey of the second part and The Warden and Fellows of Saint Paul's College of the third part.

4. Except to the extent specified in subsection one of saving. section three of this Act, nothing in this Act shall affect the provisions of section seven of the University and College Lands and Victoria Park Act, 1924-1937.

#### SCHEDULE ONE.

Sec. 2 (1)

Sec. 2 (3).

Description of land divested from trustees for Saint Paul's College (2). and vested in trustees for Wesley College.

ALL THAT piece or parcel of land having an area of 1 rood 37 perches situate in the Parish of Petersham, County of Cumberland and State of New South Wales, being part of one hundred and twenty-six acres granted to the University of Sydney on the eighteenth day of January one thousand eight hundred and fifty-five, COM-MENCING at the north-eastern corner of land vested in the trustees for Wesley College, and bounded thence on the south-west by a line bearing 169 degrees 27 minutes 30 seconds for 308 feet  $7\frac{1}{2}$  inches; thence on the south-east by lines bearing 24 degrees 41 minutes for 102 feet  $6\frac{3}{4}$  inches, and 1 degree 41 minutes for 224 feet 8 inches to the northern boundary of land vested in trustees for Saint Paul's College; and bounded thence on the north by part of that northern boundary of that last-mentioned land being a line bearing 262 degrees 17 minutes for 106 feet  $10\frac{1}{2}$  inches to the point of commencement, be the said several dimensions all a little more or less.

#### SCHEDULE TWO.

Description of site of right of way created in favour of trustees for Wesley College and others over land being part of Western Avenue.

ALL THAT piece or parcel of land having an area of 29<sup>1</sup>/<sub>2</sub> perches situate in the Parish of Petersham, County of Cumberland and State of New South Wales, being part of one hundred and twenty-six acres granted

granted to the University of Sydney on the eighteenth day of January one thousand eight hundred and fifty-five, COMMENCING at a point on the north-western boundary of land vested in the trustees for Wesley College bearing 40 degrees 49 minutes 30 seconds and distant 54 feet from the westernmost corner of that land, and bounded thence on the south-east by part of that north-western boundary of land vested in the trustees for Wesley College, being a line bearing 40 degrees 49 minutes 30 seconds for 263 feet 11 inches to the north-western corner of the land vested in the trustees for Wesley College; thence on the north by the westerly prolongation of the northern boundary of the land vested in the trustees for Wesley College, being a line bearing 262 degrees 17 minutes for 49 feet 10 inches; thence on the north-west by a line bearing 220 degrees 49 minutes 30 seconds for 225 feet 91 inches; and bounded thence on the south-west by a line bearing 130 degrees 49 minutes 30 seconds for 33 feet to the point of commencement, be the said several dimensions all a little more or less.

Sec. 3 (1).

#### SCHEDULE THREE.

#### Description of residue of land held by trustees for Saint Paul's College.

ALL THAT piece or parcel of land having an area of 14 acres 3 roods 23 perches situate in the Parish of Petersham, County of Cumberland and State of New South Wales being the whole of the land comprised in Crown Grant Registered Volume 1375 Folio 60 together with part of one hundred and twenty-six acres granted to the University of Sydney on the eighteenth day of January one thousand eight hundred and fifty-five, COMMENCING on the northwestern alignment of City Road (formerly known as Newtown Road), at a point bearing north-easterly and distant 89 feet 2<sup>3</sup>/<sub>4</sub> inches from its intersection with the northern alignment of Carillon Avenue (formerly known as Saint Paul's Road) and bounded thence on part of the south-east by the north-western alignment of City Road ninety feet wide, being lines bearing 40 degrees 28 minutes 20 seconds for 307 feet 51 inches, and 38 degrees 45 minutes for 121 feet 61 inches; thence on part of the north-east by a fenced line bearing 327 degrees 07 minutes for 55 feet 94 inches; thence on part of the south-east by a fenced line bearing 36 degrees 52 minutes for 95 feet 111 inches to a point which lies on the prolongation of the north-eastern side of a stone lodge; thence again on part of the north-east by a line bearing 306 degrees 31 minutes for 158 feet 6 inches, and by a circularly curved line of 100 feet radius concave towards the east whose length is 79 feet 101 inches and whose chord bears 329 degrees 24 minutes for 77 feet 91 inches, and again by a straight line bearing 352 degrees 17 minutes for 277 feet 104 inches; thence on part of the

#### University and College Lands (Saint Paul's College and Wesley College).

the north by a line bearing 262 degrees 17 minutes for 161 feet 8 inches; thence again on part of the north-east by a fenced line bearing 327 degrees 58 minutes for 180 feet; thence again on part of the north by a line bearing 262 degrees 17 minutes for 397 feet 11 inches to the north-eastern corner of the lands described in Schedule One to this Act; thence generally on the south-west by lines separating subject area from the lands described in Schedule One to this Act and Women's College land bearing 181 degrees 41 minutes for 224 feet 8 inches; 204 degrees 41 minutes for 102 feet 63 inches; 169 degrees 27 minutes 30 seconds for 461 feet 81 inches (partly fenced); 149 degrees 41 minutes for 124 feet 9 inches; 169 degrees 04 minutes for 50 feet (along the edge of an eaves gutter); 81 degrees 12 minutes for 2 feet 41 inches, and along a line in part fenced bearing 169 degrees 30 minutes for 118 feet 10 inches to the northern alignment of Carillon Avenue aforesaid; thence on part of the south by that alignment bearing 88 degrees 16 minutes for 20 feet to the south-western corner of a stone pillar; thence on part of the northeast by a fenced line bearing 349 degrees 04 minutes for 121 feet 7 inches; thence again on part of the south by lines passing partly along a fence, touching the north-western corner of a brick building and again passing along a fence bearing 87 degrees 27 minutes for 163 feet 91 inches; and 88 degrees 15 minutes 40 seconds for 253 feet 14 inches and bounded thence again on part of the west by a fenced line being the eastern boundary of land comprised in Crown Grant Registered Volume 2352 Folio 207, bearing 174 degrees 31 minutes for 56 feet 5 inches to the point of commencement, be the said several dimensions all a little more or less.

#### SCHEDULE FOUR.

Sec. 3 (2).

Description of site of right of way created in favour of trustees for Saint Paul's College and others over part of Wesley College land.

ALL THAT piece or parcel of land, in the Parish of Petersham, County of Cumberland and State of New South Wales, being part of one hundred and twenty-six acres granted to the University of Sydney on the eighteenth day of January one thousand eight hundred and fifty-five, COMMENCING at the north-eastern corner of the land described in Schedule One to this Act and bounded thence on the north partly by the northern boundary of the land described in Schedule One to this Act and partly by the northern boundary of Wesley College land being a line bearing 262 degrees 17 minutes for 155 feet 64 inches to the south-eastern side of a private roadway known as Western Avenue; thence on the north-west by that side of Western Avenue bearing 220 degrees 49 minutes 30 seconds for 30 feet 24 inches; thence on the south by lines bearing and distant respectively

respectively 82 degrees 17 minutes for 72 feet 3 inches, and 87 degrees 44 minutes for 101 feet 54 inches to the boundary between land described in Schedule One to this Act and Saint Paul's College land; and bounded thence on the east by part of that boundary being a line bearing 1 degree 41 minutes for 30 feet to the point of commencement, be the said several dimensions all a little more or less.

Sec. 3 (2).

#### SCHEDULE FIVE.

#### Description of site of right of way created in favour of trustees for Saint Paul's College and others over land being part of Western Avenue.

ALL THAT piece or parcel of land having an area of 3 roods 15<sup>1</sup>/<sub>2</sub> perches situate in the Parish of Petersham, County of Cumberland and State of New South Wales, being part of one hundred and twenty-six acres granted to the University of Sydney on the eighteenth day of January one thousand eight hundred and fifty-five, COM-MENCING on the northern alignment of Carillon Avenue (formerly known as Saint Paul's Road) at the south-western corner of the Women's College land, being a point bearing 268 degrees 16 minutes and distant 706 feet 21 inches from the intersection of that alignment with the western alignment of City Road and bounded thence on the east by the western boundary of the Women's College land, and by the western boundary of the Wesley College land being a line bearing 349 degrees 26 minutes for 808 feet; thence on the south-east by the north-western boundary of the Wesley College land being a line in part fenced bearing 40 degrees 49 minutes 30 seconds for 317 feet 11 inches to the north-western corner of the Wesley College land; thence on the north by the westerly prolongation of the northern boundary of the Wesley College land bearing 262 degrees 17 minutes for 49 feet 10 inches: thence on the north-west by a line bearing 220 degrees 49 minutes 30 seconds for 295 feet 73 inches; thence on the west by a line bearing 169 degrees 26 minutes for 818 feet 9 inches to the abovementioned northern alignment of Carillon Avenue; and bounded thence on the south by that alignment bearing 88 degrees 16 minutes for 33 feet 4<sup>3</sup>/<sub>4</sub> inches to the point of commencement, be the said several dimensions all a little more or less.

> By Authority: A. H. PETTIFER, Government Printer, Sydney, 1957.

I certify that this PUBLIC BILL, which originated in the LEGIS-LATIVE ASSEMBLY, has finally passed the LEGISLATIVE COUNCIL and the LEGISLATIVE ASSEMBLY of NEW SOUTH WALES.

> ALLAN PICKERING, Clerk of the Legislative Assembly.

> > \*\*\*\*\*\*\*

Legislative Assembly Chamber, Sydney, 3 April, 1957.



ANNO SEXTO

## ELIZABETHÆ II REGINÆ

### Act No. 16, 1957.

An Act to vest in trustees for The Principal and Councillors of Wesley College certain land formerly vested in trustees for The Warden and Fellows of Saint Paul's College; to declare the trusts upon which that land and certain other lands held by the trustees for such colleges shall be held; to create in favour of such trustees rights of way over certain lands; and for purposes connected therewith. [Assented to, 12th April, 1957.]

#### $\mathbf{BE}$

I have examined this Bill, and find it to correspond in all respects with the Bill as finally passed by both Houses.

> G. BOOTH, Chairman of Committees of the Legislative Assembly.

University and College Lands (Saint Paul's College and Wesley College).

**B**<sup>E</sup> it enacted by the Queen's Most Excellent Majesty, by and with the advice and consent of the Legislative Council and Legislative Assembly of New South Wales in Parliament assembled, and by the authority of the same, as follows :--

Short title and commencement.

1. (1) This Act may be cited as the "University and College Lands (Saint Paul's College and Wesley College) Act, 1957."

(2) This Act shall commence upon a day to be appointed by the Governor and notified by proclamation published in the Gazette.

Vesting of certain land in trustees for Wesley College. 2. (1) The land described in Schedule One to this Act is hereby vested in the trustees for Wesley College for an estate in fee simple freed and discharged from all trusts affecting the land immediately before the commencement of this Act.

Declaration of trusts upon which trustees for Wesley College shall hold certain land.

(2) From and after the commencement of this Act the trustees for Wesley College shall, notwithstanding any occurrence or transaction before such commencement, hold the land described in Schedule One to this Act together with the land described in the First Schedule to the indenture of subgrant mentioned in subsection four of this section and the right of way over the land described in the Second Schedule to such indenture of subgrant upon the same trusts as those for the use and benefit of The Principal and Councillors of Wesley College in and by such indenture of subgrant declared and subject to the same provisos and conditions (including, but without limiting the generality of the foregoing provisions of this subsection, the proviso or condition relating to the nomination or election of new trustees and the proviso or condition declaring the circumstances in which the trusts for the use and benefit of The Principal and Councillors of Wesley College become void cease and determine) as those in such indenture of subgrant contained.

(3)

University and College Lands (Saint Paul's College and Wesley College).

(3) Notwithstanding anything in any instrument Creation of contained, the trustees for Wesley College shall have full right of right and liberty for themselves and their successors and certain land every person authorised by them and their successors and in favour of trustees for The Principal and Councillors of Wesley College, for Wesley the Principal, Councillors, tutors, students, tradesmen, College and others. servants and visitors of Wesley College at all times by day or night with or without horses, cattle or other animals, carriages, motor cars or other vehicles of any description to pass and repass along the land described in Schedule Two to this Act as a means of access to and from the right of way mentioned in subsection two of this section from and to the land which such trustees from time to time hold as trustees for The Principal and Councillors of Wesley College.

(4) In this section—

"trustees for Wesley College" means the persons who immediately before the commencement of this Act were the trustees of the land described in the First Schedule and of the right of way over the land described in the Second Schedule to the indenture of subgrant dated the eighth day of December, one thousand nine hundred and twenty-six, and made between The University of Sydney of the first part, The Honourable Sir William Portus Cullen, The Honourable Mr. Justice Philip Whistler Street, the Reverend Leslie Ernest Bennett, Ebenezer Frank Vickery, Esquire, and Frederick Cull, Esquire of the second part and The Principal and Councillors of Wesley College of the third part.

3. (1) From and after the commencement of this Modification Act— dot in the commencement of this Modification of subgrant to Saint

Interpretation.

Modification of subgrant to Saint Paul's College and declaration of trusts upon which

(a) the indenture of subgrant mentioned in sub- of trusts section three of this section shall be read and land in construed as if the land subgranted by the modified indenture subgrant is to be held.

University and College Lands (Saint Paul's College and Wesley College).

> indenture had been the land described in Schedule Three to this Act and as if the plan on the indenture had been omitted therefrom; and

(b) the trustees for Saint Paul's College shall, notwithstanding any occurrence or transaction before such commencement, hold the land described in Schedule Three to this Act upon the same trusts as those for the use and benefit of The Warden and Fellows of Saint Paul's College in and by such indenture of subgrant declared and subject to the same provisos and conditions (including, but without limiting the generality of the foregoing provisions of this paragraph, the proviso or condition relating to the nomination or election of new trustees and the proviso or condition declaring the circumstances in which the trusts for the use and benefit of The Warden and Fellows of Saint Paul's College become void cease and determine) as those in such indenture of subgrant contained.

Creation of right of way over certain land in favour of trustees for Saint Paul's College.

(2) Notwithstanding anything in this Act or any other instrument contained, the trustees for Saint Paul's College shall have full right and liberty for themselves and their successors and every person authorised by them and their successors and for The Warden and Fellows of Saint Paul's College, the Warden, Fellows, tutors, students, tradesmen, servants and visitors of Saint Paul's College at all times by day or night with or without horses, cattle or other animals, carriages, motor cars or other vehicles of any description to pass and repass along the lands described in Schedules Four and Five to this Act as a means of access to and from Carillon Avenue from and to the land described in Schedule Three to this Act.

Interpretation. (3) In this section—

"trustees for Saint Paul's College" means the persons who immediately before the commencement of this Act were the trustees of the land described in the First Schedule to the indenture of

University and College Lands (Saint Paul's College and Wesley College).

> of subgrant dated the twenty-ninth day of October, one thousand nine hundred and twentyfour, and made between the University of Sydney of the first part The Honourable Sir William Portus Cullen, The Honourable Mr. Justice Philip Whistler Street, Alfrey Becher Stewart White, Esquire, Francis Alfred Allison Russell, Esquire, and the Reverend Arthur Henry Garnsey of the second part and The Warden and Fellows of Saint Paul's College of the third part.

4. Except to the extent specified in subsection one of Saving. section three of this Act, nothing in this Act shall affect the provisions of section seven of the University and College Lands and Victoria Park Act, 1924-1937.

#### SCHEDULE ONE.

#### Description of land divested from trustees for Saint Paul's College (2). and vested in trustees for Wesley College.

ALL THAT piece or parcel of land having an area of 1 rood 37 perches situate in the Parish of Petersham, County of Cumberland and State of New South Wales, being part of one hundred and twenty-six acres granted to the University of Sydney on the eighteenth day of January one thousand eight hundred and fifty-five, COM-MENCING at the north-eastern corner of land vested in the trustees for Wesley College, and bounded thence on the south-west by a line bearing 169 degrees 27 minutes 30 seconds for 308 feet  $7\frac{1}{2}$  inches; thence on the south-east by lines bearing 24 degrees 41 minutes for 102 feet  $6\frac{3}{4}$  inches, and 1 degree 41 minutes for 224 feet 8 inches to the northern boundary of land vested in trustees for Saint Paul's College; and bounded thence on the north by part of that northern boundary of that last-mentioned land being a line bearing 262 degrees 17 minutes for 106 feet  $10\frac{1}{2}$  inches to the point of commencement, be the said several dimensions all a little more or less.

#### SCHEDULE TWO.

Sec. 2 (3).

Sec. 2 (1)

Description of site of right of way created in favour of trustees for Wesley College and others over land being part of Western Avenue.

ALL THAT piece or parcel of land having an area of 29½ perches situate in the Parish of Petersham, County of Cumberland and State of New South Wales, being part of one hundred and twenty-six acres granted

University and College Lands (Saint Paul's College and Wesley College).

granted to the University of Sydney on the eighteenth day of January one thousand eight hundred and fifty-five, COMMENCING at a point on the north-western boundary of land vested in the trustees for Wesley College bearing 40 degrees 49 minutes 30 seconds and distant 54 feet from the westernmost corner of that land, and bounded thence on the south-east by part of that north-western boundary of land vested in the trustees for Wesley College, being a line bearing 40 degrees 49 minutes 30 seconds for 263 feet 11 inches to the north-western corner of the land vested in the trustees for Wesley College; thence on the north by the westerly prolongation of the northern boundary of the land vested in the trustees for Wesley College, being a line bearing 262 degrees 17 minutes for 49 feet 10 inches; thence on the north-west by a line bearing 220 degrees 49 minutes 30 seconds for 225 feet 94 inches; and bounded thence on the south-west by a line bearing 130 degrees 49 minutes 30 seconds for 33 feet to the point of commencement, be the said several dimensions all a little more or less.

Sec. 3 (1).

#### SCHEDULE THREE.

#### Description of residue of land held by trustees for Saint Paul's College.

ALL THAT piece or parcel of land having an area of 14 acres 3 roods 23 perches situate in the Parish of Petersham, County of Cumberland and State of New South Wales being the whole of the land comprised in Crown Grant Registered Volume 1375 Folio 60 together with part of one hundred and twenty-six acres granted to the University of Sydney on the eighteenth day of January one thousand eight hundred and fifty-five, COMMENCING on the northwestern alignment of City Road (formerly known as Newtown Road), at a point bearing north-easterly and distant 89 feet 23 inches from its intersection with the northern alignment of Carillon Avenue (formerly known as Saint Paul's Road) and bounded thence on part of the south-east by the north-western alignment of City Road ninety feet wide, being lines bearing 40 degrees 28 minutes 20 seconds for 307 feet 51 inches, and 38 degrees 45 minutes for 121 feet 61 inches; thence on part of the north-east by a fenced line bearing 327 degrees 07 minutes for 55 feet 94 inches; thence on part of the south-east by a fenced line bearing 36 degrees 52 minutes for 95 feet 111 inches to a point which lies on the prolongation of the north-eastern side of a stone lodge; thence again on part of the north-east by a line bearing 306 degrees 31 minutes for 158 feet 6 inches, and by a circularly curved line of 100 feet radius concave towards the east whose length is 79 feet 101 inches and whose chord bears 329 degrees 24 minutes for 77 feet 91 inches, and again by a straight line bearing 352 degrees 17 minutes for 277 feet 104 inches; thence on part of the

the north by a line bearing 262 degrees 17 minutes for 161 feet 8 inches; thence again on part of the north-east by a fenced line bearing 327 degrees 58 minutes for 180 feet; thence again on part of the north by a line bearing 262 degrees 17 minutes for 397 feet 13 inches to the north-eastern corner of the lands described in Schedule One to this Act; thence generally on the south-west by lines separating subject area from the lands described in Schedule One to this Act and Women's College land bearing 181 degrees 41 minutes for 224 feet 8 inches; 204 degrees 41 minutes for 102 feet 63 inches; 169 degrees 27 minutes 30 seconds for 461 feet 81 inches (partly fenced); 149 degrees 41 minutes for 124 feet 9 inches; 169 degrees 04 minutes for 50 feet (along the edge of an eaves gutter); 81 degrees 12 minutes for 2 feet 41 inches, and along a line in part fenced bearing 169 degrees 30 minutes for 118 feet 10 inches to the northern alignment of Carillon Avenue aforesaid; thence on part of the south by that alignment bearing 88 degrees 16 minutes for 20 feet to the south-western corner of a stone pillar; thence on part of the northeast by a fenced line bearing 349 degrees 04 minutes for 121 feet 7 inches; thence again on part of the south by lines passing partly along a fence, touching the north-western corner of a brick building and again passing along a fence bearing 87 degrees 27 minutes for 163 feet 91 inches; and 88 degrees 15 minutes 40 seconds for 253 feet 13 inches and bounded thence again on part of the west by a fenced line being the eastern boundary of land comprised in Crown Grant Registered Volume 2352 Folio 207, bearing 174 degrees 31 minutes for 56 feet 5 inches to the point of commencement, be the said several dimensions all a little more or less.

#### SCHEDULE FOUR.

Sec. 3 (2).

#### Description of site of right of way created in favour of trustees for Saint Paul's College and others over part of Wesley College land.

ALL THAT piece or parcel of land, in the Parish of Petersham, County of Cumberland and State of New South Wales, being part of one hundred and twenty-six acres granted to the University of Sydney on the eighteenth day of January one thousand eight hundred and fifty-five, COMMENCING at the north-eastern corner of the land described in Schedule One to this Act and bounded thence on the north partly by the northern boundary of the land described in Schedule One to this Act and partly by the northern boundary of Wesley College land being a line bearing 262 degrees 17 minutes for 155 feet 6<sup>‡</sup> inches to the south-eastern side of a private roadway known as Western Avenue; thence on the north-west by that side of Western Avenue bearing 220 degrees 49 minutes 30 seconds for 30 feet 2<sup>‡</sup> inches; thence on the south by lines bearing and distant respectively

respectively 82 degrees 17 minutes for 72 feet 3 inches, and 87 degrees 44 minutes for 101 feet 54 inches to the boundary between land described in Schedule One to this Act and Saint Paul's College land; and bounded thence on the east by part of that boundary being a line bearing 1 degree 41 minutes for 30 feet to the point of commencement, be the said several dimensions all a little more or less.

Sec. 3 (2).

#### SCHEDULE FIVE.

#### Description of site of right of way created in favour of trustees for Saint Paul's College and others over land being part of Western Avenue.

ALL THAT piece or parcel of land having an area of 3 roods 151 perches situate in the Parish of Petersham, County of Cumberland and State of New South Wales, being part of one hundred and twenty-six acres granted to the University of Sydney on the eighteenth day of January one thousand eight hundred and fifty-five, COM-MENCING on the northern alignment of Carillon Avenue (formerly known as Saint Paul's Road) at the south-western corner of the Women's College land, being a point bearing 268 degrees 16 minutes and distant 706 feet 21 inches from the intersection of that alignment with the western alignment of City Road and bounded thence on the east by the western boundary of the Women's College land, and by the western boundary of the Wesley College land being a line bearing 349 degrees 26 minutes for 808 feet; thence on the south-east by the north-western boundary of the Wesley College land being a line in part fenced bearing 40 degrees 49 minutes 30 seconds for 317 feet 11 inches to the north-western corner of the Wesley College land; thence on the north by the westerly prolongation of the northern boundary of the Wesley College land bearing 262 degrees 17 minutes for 49 feet 10 inches; thence on the north-west by a line bearing 220 degrees 49 minutes 30 seconds for 295 feet 7<sup>3</sup>/<sub>4</sub> inches; thence on the west by a line bearing 169 degrees 26 minutes for 818 feet 9 inches to the abovementioned northern alignment of Carillon Avenue; and bounded thence on the south by that alignment bearing 88 degrees 16 minutes for 33 feet 43 inches to the point of commencement, be the said several dimensions all a little more or less.

In the name and on behalf of Her Majesty I assent to this Act.

### J. NORTHCOTT,

Governor.

Government House, Sydney, 12th April, 1957.