New South Wales.



ANNO NONO

GEORGII VI REGIS.

Act No. 26, 1945.

An Act to enable the Bulli Shire Council to sell to Australian Iron & Steel Limited portion of certain lands acquired for the purpose of public recreation; to amend the Local Government Act, 1919; and for purposes connected therewith. [Assented to, 22nd October, 1945.]

BE it enacted by the King's Most Excellent Majesty, by and with the advice and consent of the Legislative Council and Legislative Assembly of New South Wales in Parliament assembled, and by the authority of the same, as follows:—

1. This Act may be cited as the "Bulli (Slacky Flat) Short title. Land Sale Act, 1945."

91439

Power of Bulli Shire Council to sell certain land.

- 2. Notwithstanding anything contained in any Act, the Bulli Shire Council may, upon such conditions as it deems fit, transfer to Australian Iron & Steel Limited (hereinafter referred to as "the company") the land described in the First Schedule to this Act in consideration of—
 - (a) the payment by the company to the said council of the sum of three hundred and fifty pounds, and
 - (b) the transfer by the company to the said council of the land described in the Second Schedule to this Act.

Upon the transfer of the land described in the Second Schedule to this Act to the Bulli Shire Council pursuant to paragraph (b) of this section the said council shall hold such land for public recreation purposes.

Proceeds of sale—how dealt with.

- 3. The proceeds of the sale shall be paid into the general fund of the Bulli Shire Council and shall be expended by that council in the improvement of—
 - (a) the residue of the land comprised in Certificate of Title Volume 5148 Folio 85 remaining after transfer to the company of the land described in the First Schedule to this Act; or
 - (b) the land described in the Second Schedule to this Act after transfer thereof to the council pursuant to section two of this Act.

FIRST SCHEDULE.


All that piece or parcel of land situate at Bulli in the Shire of Bulli Parish of Wonona County of Camden and State of New South Wales being part of the land comprised in Certificate of Title Volume 5148 Folio 85 and having an area of 11 acres 1 rood 34½ perches. Commencing at a point bearing 72 degrees 38 minutes 40 seconds and distant 634.6 links from the North Western corner of land comprised in Certificate of Title Volume 5148 Folio 85 and bounded thence on the North by part of the Northern boundary of the land in the said Certificate of Title bearing 72 degrees 38 minutes 40 seconds for a distance of 2522.7 links thence on the East by a line bearing 162 degrees 38 minutes 40 seconds for a distance of 454.5 links thence

on the South by a line bearing 252 degrees 38 minutes 40 seconds for a distance of 2522.7 links thence on the West by a line bearing 342 degrees 38 minutes 40 seconds for a distance of 454.5 links to the point of commencement. Be the said several dimensions all a little more or less.

SECOND SCHEDULE.

ALL that piece or parcel of land situate at Bulli in the Shire of Bulli Parish of Wonona County of Camden and State of New South Wales being part of the land comprised in Certificate of Title Volume 4841 Folio 98. Commencing at the North Western corner of the land described in the First Schedule to this Act bearing 72 degrees 38 minutes 40 seconds and distant 634.6 links from the North Western corner of the land comprised in Certificate of Title Volume 5148 Folio 85 and bounded thence on part of the South by part of the Northern boundary of the land comprised in Certificate of Title Volume 5148 Folio 85 being a line bearing 252 degrees 38 minutes 40 seconds for a distance of 634.6 links thence on part of the East by the Western boundary of the land comprised in Certificate of Title Volume 5148 Folio 85 being a line bearing 180 degrees 54 minutes 30 seconds for a distance of 824.2 links to the South Western corner of the land comprised in Certificate of Title Volume 5148 Folio 85 and bounded thence again on part of the South by part of the Southern boundary of the land comprised in Certificate of Title Volume 4841 Folio 98 being a line bearing 269 degrees 22 minutes 20 seconds for a distance of 1460 links and bounded thence on the West by a line bearing 0 degrees 54 minutes 30 seconds for a distance of 581.6 links and bounded thence on the North by a line bearing 72 degrees 38 minutes 40 seconds for a distance of 2108.7 links and bounded thence again on part of the East by a line bearing 162 degrees 38 minutes 40 seconds for a distance of 190 links to the point of commencement. Be the said several dimensions all a little more or less containing an area of 12 acres 3 roods 18 perches or thereabouts.

By Authority: THOMAS HENRY TENNANT, Government Printer, Sydney, 1945. [3d.]



I certify that this Public Bill, which originated in the Legislative Assembly, has finally passed the Legislative Council and the Legislative Assembly of New South Wales.

W. R. McCOURT,

Clerk of the Legislative Assembly.

Legislative Assembly Chamber, Sydney, 11 October, 1945.

New South Wales.



ANNO NONO

GEORGII VI REGIS

Act No. 26, 1945.

An Act to enable the Bulli Shire Council to sell to Australian Iron & Steel Limited portion of certain lands acquired for the purpose of public recreation; to amend the Local Government Act, 1919; and for purposes connected therewith. [Assented to, 22nd October, 1945.]

BE it enacted by the King's Most Excellent Majesty, by and with the advice and consent of the Legislative Council and Legislative Assembly of New South Wales in Parliament assembled, and by the authority of the same, as follows:—

1. This Act may be cited as the "Bulli (Slacky Flat) Short title. Land Sale Act, 1945."

2.

I have examined this Bill, and find it to correspond in all respects with the Bill as finally passed by both Houses.

G. BOOTH,

Chairman of Committees of the Legislative Assembly.

Power of Bulli Shire Council to sell certain land.

- 2. Notwithstanding anything contained in any Act, the Bulli Shire Council may, upon such conditions as it deems fit, transfer to Australian Iron & Steel Limited (hereinafter referred to as "the company") the land described in the First Schedule to this Act in consideration of—
 - (a) the payment by the company to the said council of the sum of three hundred and fifty pounds, and
 - (b) the transfer by the company to the said council of the land described in the Second Schedule to this Act.

Upon the transfer of the land described in the Second Schedule to this Act to the Bulli Shire Council pursuant to paragraph (b) of this section the said council shall hold such land for public recreation purposes.

Proceeds of sale—how dealt with.

- 3. The proceeds of the sale shall be paid into the general fund of the Bulli Shire Council and shall be expended by that council in the improvement of—
 - (a) the residue of the land comprised in Certificate of Title Volume 5148 Folio 85 remaining after transfer to the company of the land described in the First Schedule to this Act; or
 - (b) the land described in the Second Schedule to this Act after transfer thereof to the council pursuant to section two of this Act.

FIRST SCHEDULE.

ALL that piece or parcel of land situate at Bulli in the Shire of Bulli Parish of Wonona County of Camden and State of New South Wales being part of the land comprised in Certificate of Title Volume 5148 Folio 85 and having an area of 11 acres 1 rood 34½ perches. Commencing at a point bearing 72 degrees 38 minutes 40 seconds and distant 634.6 links from the North Western corner of land comprised in Certificate of Title Volume 5148 Folio 85 and bounded thence on the North by part of the Northern boundary of the land in the said Certificate of Title bearing 72 degrees 38 minutes 40 seconds for a distance of 2522.7 links thence on the East by a line bearing 162 degrees 38 minutes 40 seconds for a distance of 454.5 links thence

on the South by a line bearing 252 degrees 38 minutes 40 seconds for a distance of 2522.7 links thence on the West by a line bearing 342 degrees 38 minutes 40 seconds for a distance of 454.5 links to the point of commencement. Be the said several dimensions all a little more or less.

SECOND SCHEDULE.

ALL that piece or parcel of land situate at Bulli in the Shire of Bulli Parish of Wonona County of Camden and State of New South Wales being part of the land comprised in Certificate of Title Volume 4841 Folio 98. Commencing at the North Western corner of the land described in the First Schedule to this Act bearing 72 degrees 38 minutes 40 seconds and distant 634.6 links from the North Western corner of the land comprised in Certificate of Title Volume 5148 Folio 85 and bounded thence on part of the South by part of the Northern boundary of the land comprised in Certificate of Title Volume 5148 Folio 85 being a line bearing 252 degrees 38 minutes 40 seconds for a distance of 634.6 links thence on part of the East by the Western boundary of the land comprised in Certificate of Title Volume 5148 Folio 85 being a line bearing 180 degrees 54 minutes 30 seconds for a distance of 824.2 links to the South Western corner of the land comprised in Certificate of Title Volume 5148 Folio 85 and bounded thence again on part of the South by part of the Southern boundary of the land comprised in Certificate of Title Volume 4841 Folio 98 being a line bearing 269 degrees 22 minutes 20 seconds for a distance of 1460 links and bounded thence on the West by a line bearing 0 degrees 54 minutes 30 seconds for a distance of 581.6 links and bounded thence on the North by a line bearing 72 degrees 38 minutes 40 seconds for a distance of 2108.7 links and bounded thence again on part of the East by a line bearing 162 degrees 38 minutes 40 seconds for a distance of 190 links to the point of commencement. Be the said several dimensions all a little more or less containing an area of 12 acres 3 roods 18 perches or thereabouts.

In the name and on behalf of His Majesty I assent to this Act.

F. R. JORDAN, Lieutenant-Governor.

Government House, Sydney, 22nd October, 1945. : AND SANDER STATE OF S This Public Bill originated in the Legislative Assembly, and, having this day passed, is now ready for presentation to the Legislative Council for its concurrence.

W. R. McCOURT, Clerk of the Legislative Assembly. Legislative Assembly Chamber, Sydney, 27 September, 1945.

New South Wales.



ANNO NONO

GEORGII VI REGIS.

Act No. , 1945.

An Act to enable the Bulli Shire Council to sell to Australian Iron & Steel Limited portion of certain lands acquired for the purpose of public recreation; to amend the Local Government Act, 1919; and for purposes connected therewith.

BE it enacted by the King's Most Excellent Majesty, by and with the advice and consent of the Legislative Council and Legislative Assembly of New South Wales in Parliament assembled, and by the authority of the same, as follows:—

1. This Act may be cited as the "Bulli (Slacky Flat) short title. Land Sale Act, 1945."

2. Notwithstanding anything contained in any Act, Power of the Bulli Shire Council may, upon such conditions as it Bulli Shire Council to deems fit, transfer to Australian Iron & Steel Limited sell certain (hereinafter referred to as "the company") the land land. 5 described in the First Schedule to this Act in consideration of-

- (a) the payment by the company to the said council of the sum of three hundred and fifty pounds,
- 10 (b) the transfer by the company to the said council of the land described in the Second Schedule to this Act.

15

Upon the transfer of the land described in the Second Schedule to this Act to the Bulli Shire Council pursuant to paragraph (b) of this section the said council shall hold such land for public recreation purposes.

3. The proceeds of the sale shall be paid into the Proceeds of general fund of the Bulli Shire Council and shall be sale-how dealt with. 20 expended by that council in the improvement of—

- (a) the residue of the land comprised in Certificate of Title Volume 5148 Folio 85 remaining after transfer to the company of the land described in the First Schedule to this Act; or
- (b) the land described in the Second Schedule to 25 this Act after transfer thereof to the council pursuant to section two of this Act.

FIRST SCHEDULE.

ALL that piece or parcel of land situate at Bulli in the Shire of Bulli 30 Parish of Wonona County of Camden and State of New South Wales being part of the land comprised in Certificate of Title Volume 5148 Folio 85 and having an area of 11 acres 1 rood 342 perches. Commencing at a point bearing 72 degrees 38 minutes 40 seconds and distant 634.6 links from the North Western corner of land comprised 35 in Certificate of Title Volume 5148 Folio 85 and bounded thence on


the North by part of the Northern boundary of the land in the said Certificate of Title bearing 72 degrees 38 minutes 40 seconds for a distance of 2522.7 links thence on the East by a line bearing 162 degrees 38 minutes 40 seconds for a distance of 454.5 links thence

on the South by a line bearing 252 degrees 38 minutes 40 seconds for a distance of 2522.7 links thence on the West by a line bearing 342 degrees 38 minutes 40 seconds for a distance of 454.5 links to the point of commencement. Be the said several dimensions all a little 5 more or less.

SECOND SCHEDULE.

ALL that piece or parcel of land situate at Bulli in the Shire of Bulli Parish of Wonona County of Camden and State of New South Wales being part of the land comprised in Certificate of Title Volume 4841

- 10 Folio 98. Commencing at the North Western corner of the land described in the First Schedule to this Act bearing 72 degrees 38 minutes 40 seconds and distant 634.6 links from the North Western corner of the land comprised in Certificate of Title Volume 5148 Folio 85 and bounded thence on part of the South by part of the Northern
- 15 boundary of the land comprised in Certificate of Title Volume 5148
 Folio 85 being a line bearing 252 degrees 38 minutes 40 seconds for
 a distance of 634.6 links thence on part of the East by the Western
 boundary of the land comprised in Certificate of Title Volume 5148
 Folio 85 being a line bearing 180 degrees 54 minutes 30 seconds for
- 20 a distance of 824.2 links to the South Western corner of the land comprised in Certificate of Title Volume 5148 Folio 85 and bounded thence again on part of the South by part of the Southern boundary of the land comprised in Certificate of Title Volume 4841 Folio 98 being a line bearing 269 degrees 22 minutes 20 seconds for a distance
- 25 of 1460 links and bounded thence on the West by a line bearing 0 degrees 54 minutes 30 seconds for a distance of 581.6 links and bounded thence on the North by a line bearing 72 degrees 38 minutes 40 seconds for a distance of 2108.7 links and bounded thence again on part of the East by a line bearing 162 degrees 38 minutes 40
- 30 seconds for a distance of 190 links to the point of commencement. Be the said several dimensions all a little more or less containing an area of 12 acres 3 roods 18 perches or thereabouts.



No. , 1945.

A BILL

To enable the Bulli Shire Council to sell to Australian Iron & Steel Limited portion of certain lands acquired for the purpose of public recreation; to amend the Local Government Act, 1919; and for purposes connected therewith.

[Mr. Cahill;—25 September, 1945.]

BE it enacted by the King's Most Excellent Majesty, by and with the advice and consent of the Legislative Council and Legislative Assembly of New South Wales in Parliament assembled, and by the authority of the same, as follows:—

1. This Act may be cited as the "Bulli (Slacky Flat) short title. Land Sale Act, 1945."

2. Notwithstanding anything contained in any Act, Power of the Bulli Shire Council may, upon such conditions as it Council to deems fit, transfer to Australian Iron & Steel Limited sell certain (hereinafter referred to as "the company") the land land. 5 described in the First Schedule to this Act in consideration of-

- (a) the payment by the company to the said council of the sum of three hundred and fifty pounds,
- 10 (b) the transfer by the company to the said council of the land described in the Second Schedule to this Act.

15

Upon the transfer of the land described in the Second Schedule to this Act to the Bulli Shire Council pursuant to paragraph (b) of this section the said council shall hold such land for public recreation purposes.

3. The proceeds of the sale shall be paid into the Proceeds of general fund of the Bulli Shire Council and shall be sale-how dealt with. 20 expended by that council in the improvement of—

- (a) the residue of the land comprised in Certificate of Title Volume 5148 Folio 85 remaining after transfer to the company of the land described in the First Schedule to this Act; or
- (b) the land described in the Second Schedule to 25 this Act after transfer thereof to the council pursuant to section two of this Act.

FIRST SCHEDULE.

ALL that piece or parcel of land situate at Bulli in the Shire of Bulli 30 Parish of Wonona County of Camden and State of New South Wales being part of the land comprised in Certificate of Title Volume 5148 Folio 85 and having an area of 11 acres 1 rood 34½ perches. Commencing at a point bearing 72 degrees 38 minutes 40 seconds and distant 634.6 links from the North Western corner of land comprised 35 in Certificate of Title Volume 5148 Folio 85 and bounded thence on the North by part of the Northern boundary of the land in the said Certificate of Title bearing 72 degrees 38 minutes 40 seconds for a distance of 2522.7 links thence on the East by a line bearing 162 degrees 38 minutes 40 seconds for a distance of 454.5 links thence

on the South by a line bearing 252 degrees 38 minutes 40 seconds for a distance of 2522.7 links thence on the West by a line bearing 342 degrees 38 minutes 40 seconds for a distance of 454.5 links to the point of commencement. Be the said several dimensions all a little 5 more or less.

SECOND SCHEDULE.


ALL that piece or parcel of land situate at Bulli in the Shire of Bulli Parish of Wonona County of Camden and State of New South Wales being part of the land comprised in Certificate of Title Volume 4841

- 10 Folio 98. Commencing at the North Western corner of the land described in the First Schedule to this Act bearing 72 degrees 38 minutes 40 seconds and distant 634.6 links from the North Western corner of the land comprised in Certificate of Title Volume 5148 Folio 85 and bounded thence on part of the South by part of the Northern
- 15 boundary of the land comprised in Certificate of Title Volume 5148
 Folio 85 being a line bearing 252 degrees 38 minutes 40 seconds for
 a distance of 634.6 links thence on part of the East by the Western
 boundary of the land comprised in Certificate of Title Volume 5148
 Folio 85 being a line bearing 180 degrees 54 minutes 30 seconds for
- 20 a distance of 824.2 links to the South Western corner of the land comprised in Certificate of Title Volume 5148 Folio 85 and bounded thence again on part of the South by part of the Southern boundary of the land comprised in Certificate of Title Volume 4841 Folio 98 being a line bearing 269 degrees 22 minutes 20 seconds for a distance
- 25 of 1460 links and bounded thence on the West by a line bearing 0 degrees 54 minutes 30 seconds for a distance of 581.6 links and bounded thence on the North by a line bearing 72 degrees 38 minutes 40 seconds for a distance of 2108.7 links and bounded thence again on part of the East by a line bearing 162 degrees 38 minutes 40
- 30 seconds for a distance of 190 links to the point of commencement. Be the said several dimensions all a little more or less containing an area of 12 acres 3 roods 18 perches or thereabouts.

EXPLANATORY NOTE.

THE object of this Bill is to empower the Bulli Shire Council to transfer to Australian Iron & Steel Limited 11 acres 1 rood 34½ perches of land which is part of land purchased by the Council for the purpose of public recreation. In exchange for this land the Company is to transfer to the Council other adjoining land of an area of 12 acres 3 roods 18 perches and pay to the Council an amount of three hundred and fifty pounds.

The land and money so received by the Council are to be used for public recreation purposes.



A BILL

To enable the Bulli Shire Council to sell to Australian Iron & Steel Limited portion of certain lands acquired for the purpose of public recreation; to amend the Local Government Act, 1919; and for purposes connected therewith.

[Mr. Cahill;—25 September, 1945.]

BE it enacted by the King's Most Excellent Majesty, by and with the advice and consent of the Legislative Council and Legislative Assembly of New South Wales in Parliament assembled, and by the authority of the same, as follows:—

1. This Act may be cited as the "Bulli (Slacky Flat) short title. Land Sale Act, 1945."

2. Notwithstanding anything contained in any Act, Power of the Bulli Shire Council may, upon such conditions as it Council to deems fit, transfer to Australian Iron & Steel Limited sell certain (hereinafter referred to as "the company") the land 5 described in the First Schedule to this Act in consideration of-

- (a) the payment by the company to the said council of the sum of three hundred and fifty pounds,
- (b) the transfer by the company to the said council 10 of the land described in the Second Schedule to this Act.

15

Upon the transfer of the land described in the Second Schedule to this Act to the Bulli Shire Council pursuant to paragraph (b) of this section the said council shall hold such land for public recreation purposes.

3. The proceeds of the sale shall be paid into the Proceeds of general fund of the Bulli Shire Council and shall be sale—how dealt with. expended by that council in the improvement of—

- (a) the residue of the land comprised in Certificate of Title Volume 5148 Folio 85 remaining after transfer to the company of the land described in the First Schedule to this Act; or
- (b) the land described in the Second Schedule to :25 this Act after transfer thereof to the council pursuant to section two of this Act.

FIRST SCHEDULE.

ALL that piece or parcel of land situate at Bulli in the Shire of Bulli 30 Parish of Wonona County of Camden and State of New South Wales being part of the land comprised in Certificate of Title Volume 5148 Folio 85 and having an area of 11 acres 1 rood 34½ perches. Commencing at a point bearing 72 degrees 38 minutes 40 seconds and distant 634.6 links from the North Western corner of land comprised 35 in Certificate of Title Volume 5148 Folio 85 and bounded thence on the North by part of the Northern boundary of the land in the said Certificate of Title bearing 72 degrees 38 minutes 40 seconds for a distance of 2522.7 links thence on the East by a line bearing 162 degrees 38 minutes 40 seconds for a distance of 454.5 links thence

3

Bulli (Slacky Flat) Land Sale.

on the South by a line bearing 252 degrees 38 minutes 40 seconds for a distance of 2522.7 links thence on the West by a line bearing 342 degrees 38 minutes 40 seconds for a distance of 454.5 links to the point of commencement. Be the said several dimensions all a little 5 more or less.

SECOND SCHEDULE.

ALL that piece or parcel of land situate at Bulli in the Shire of Bulli Parish of Wonona County of Camden and State of New South Wales being part of the land comprised in Certificate of Title Volume 4841

- 10 Folio 98. Commencing at the North Western corner of the land described in the First Schedule to this Act bearing 72 degrees 38 minutes 40 seconds and distant 634.6 links from the North Western corner of the land comprised in Certificate of Title Volume 5148 Folio 85 and bounded thence on part of the South by part of the Northern
- 15 boundary of the land comprised in Certificate of Title Volume 5148 Folio 85 being a line bearing 252 degrees 38 minutes 40 seconds for a distance of 634.6 links thence on part of the East by the Western boundary of the land comprised in Certificate of Title Volume 5148 Folio 85 being a line bearing 180 degrees 54 minutes 30 seconds for
- 20 a distance of 824.2 links to the South Western corner of the land comprised in Certificate of Title Volume 5148 Folio 85 and bounded thence again on part of the South by part of the Southern boundary of the land comprised in Certificate of Title Volume 4841 Folio 98 being a line bearing 269 degrees 22 minutes 20 seconds for a distance
- 25 of 1460 links and bounded thence on the West by a line bearing 0 degrees 54 minutes 30 seconds for a distance of 581.6 links and bounded thence on the North by a line bearing 72 degrees 38 minutes 40 seconds for a distance of 2108.7 links and bounded thence again on part of the East by a line bearing 162 degrees 38 minutes 40
- 30 seconds for a distance of 190 links to the point of commencement. Be the said several dimensions all a little more or less containing an area of 12 acres 3 roods 18 perches or thereabouts.